



GET INTO THE ZONE!

FAMILY AQUATIC CENTER













Zero Depth Beach Area • 250-ft. Water Slide • Pre-School Frog Slide
Flotation "Lilly" Pads • Interactive Water Play • Two 1-Meter Diving Boards
Full Service Concession Stand • Swim Lessons • Lap Swim • Water Basketball
Sand Play Area • Handicap Accessible • Open Early June - Labor Day

(509) 754-3456 • 780 A St. S.E. in Ephrata • www.ephrata.org



Developed Lots Available!

Nestled in a spacious landscape of unique beauty, the Legacy Resort offers rich amenities and spectacular views, featuring an exemplary 18-hole public golf course and driving range.

Real Estate: Toni Stanford

ToniStanfordRealtor@gmail.com

509.989.5500



Gated Community on Potholes Reservoir!

At The Legacy Resort, you are surround by nature and all the adventure Central Washington has to offer. With the beauty of all four seasons and OVER 300 days of sunshine, the opportunities to enjoy the outdoors to their fullest are endless. We are conveniently located less than 20 miles from Moses Lake and Othello, in the heart of the Columbia Basin.



EXPERIENCE LEGAC

THE PERSON NAMED IN

Fore!

The Legacy Golf Course offers 5,203 yards from the tips and features a links-style back 9 for a par 68. The course, driving range, and practice green make it a perfect facility for tournament golf, or a casual outing.

> Pro-shop: 509.346.9491



GRANT COUNTY WASHINGTON

Just Natural Ingredients

Fishing • Hunting • Camping
Hiking • Golfing • RVin
Watchable Wildlife • Wine Tasting

Rocky Ford Creek



For more information about Grant County Accommodations, RV Parks and Campgrounds:

Grant County Tourism Commission | P.O. Box 37, Ephrata, WA 98823
800.992.6234 | TourGrantCounty.com











Camp. Swim. Relax.

Plan your stay now in Moses Lake! For information on hotels, motels, campgrounds and RV resorts visit

 $tour moses lake.com/rv\hbox{-} and\hbox{-} camp grounds$



155 to Omak **GRANT COUNTY** to Bridgeport **Coulee Dam** Coulee **Electric City** Grand Coulee Dam Steamboat Rock State Park AREA MAP 174 to Spokane 155 The Columbia Basin to Spokane Hartline to Bridgeport 2 Hanford Reach National Monument -17 Saddle Mountain National Wildlife Refuge to Wenatchee Quincy/Ancient Lakes & Palisades 2 Coulee Columbia National HIGHWAY/FREEWAY City Wildlife Refuge Sun Lakes MAIN ROAD **Coulee Corridor National Summer Falls** Scenic Byway Drive **UNPAVED ROAD** Lake Wilson Creek Lenore Caves 17 28 **Palisades** to Spokane to Wenatchee Soap Lake 28 **Ephrata** Big Bend 282 Community College Winchester 28 Quincy **Grant County** International Rocky Ford Creek Wetlands Airport Crescent Bar Recreation Area 283 281 Main Access **Moses Lake** The Gorge 90 George to Spokane 17 **Potholes State Park** Frenchman Coulee **Feathers Boat Launch** "Grandfather Cuts Loose the Ponies" 262 Vantage Viewpoint Potholes/MarDon Wanapum Vista & Echo Viewpoints Vantage 262 MARSH to Seattle 90 UNIT II 17 Sand Hollow **Royal City** McManamon Rd 26 Campground MARSH UNIT 111 WANAP COLUMBIA NATIONAL **Wanapum Dam** Viewpoint **Sand Dunes** Grant PUD Visitors Center at Wanapum Dam ROYAL **Othello** to Pullman **UNIT IV** 26 Schawana 26 Lower Crab Creek Rd. 243 HANFORD REACH Mattawa Saddle Mountain Summit NATIONAL MONUMENT 17 SADDLE MOUNTAIN NAT. WILDLIFE REFUGE to Pasco 24 24 Desert Aire **Priest Rapids** © 2023 NW Weekend Getaways **White Bluffs** to Yakima **Recreation Area** OF ENERGY Scenic Overlook Wanapum 240 Heritage Center

GRANT COUNTY

EASTERN WASHINGTON VACATION & TRAVEL PLANNER





(360) 902-8844 discoverpass.wa.gov A Discover Pass is required for vehicle access to Washington State parks and recreation lands managed by the Washington State Parks and Recreation Commission, the Washington Department of Fish and Wildlife (WDFW), and the Washington State Department of Natural Resources (DNR). They are easy to purchase and one pass can be transferred between two vehicles.

Annual pass: Inside park \$30.00 Outside park \$35.00 One-day pass: Inside park \$10.00 Outside park \$11.50

GRANT COUNTY ART ORGANIZATIONS



Columbia Basin Allied Arts

7662 Chanute St NE Moses Lake, WA 98837 (509) 393-1055 cba-arts.org

Central Basin Community Concert Association

P.O. Box 2203 Moses Lake, WA 98837 (460) 590-0932 or (509) 750-2074 communityconcertsml.com

Masquers Theater

322 Main Ave E. Soap Lake, WA 8851 (509) 246-2611 masquers.com

Quincy Valley Allied Arts

P.O. Box 1056 Quincy, WA 98848 (509) 293-1055 quincy-valley-allied-arts.org

Quincy Valley Historical Society & Museum

415 F St. S.W. Quincy, WA 98848 (509) 787-4685 qvhsm.org

TABLE OF CONTENTS

| Welcome to Grant County | 6 |
|--|----|
| Attractions | 8 |
| Bird Watching | 11 |
| Regional Lakes | 13 |
| Golfing | 16 |
| The Columbia Basin | 18 |
| Hanford Reach National Monument - Saddle Mountain National Wildlife Refuge | 23 |
| Quincy/Ancient Lakes & Palisades | 29 |
| Columbia National Wildlife Refuge | 32 |
| Grant County Wine Country | 36 |
| Coulee Corridor National Scenic Byway | 37 |
| Moses Lake | 43 |
| Coulee City | 52 |
| Ice Age Floods | 56 |
| Electric City | 57 |
| Grand Coulee | 63 |



City of Moses Lake Visitor Information Center

401 Balsam St. Moses Lake, WA 98837 (509) 764-3820 www.tourmoseslake.com



Coulee Corridor National Scenic Byway

PO Box 123 Grand Coulee, WA 99133 www.couleecorridor.com

NORTHWEST Weekend Get-Aways

(509) 430-2577 | NWweekendgetaways@gmail.com 3729 S. Quincy Pl., Kennewick, WA 99337

Publisher/Editor: Harry Hayter

Design: Jared Bates

Cover Photo: Paula Zanter-Stout

© 2023 NW Weekend Getaways, LLC. All rights reserved. Use of maps and information in other publications or electronic media, including internet is prohibited without written approval from NW Weekend Getaways. This publication was authorized by the Grant County Tourism Commission. While every effort has been made to avoid errors in this publication, NWWG and the Grant County Tourism Commission assume no liability to any individual or organization for errors or omissions.







WELCOME TO GRANT COUNTY

Grant County has what you're looking for - choose from our year-round recreation options that include water sports and beaches, fishing and hunting, camping and hiking, golfing and more!







Hike Northrup Canyon or Quincy Ancient Lakes, climb the feathers at Frenchman Coulee, ride the dunes in Moses Lake, hunt our vast public lands, or fish the world-class bass lakes of Banks and Potholes Reservoir.

Or enjoy the land in a different way with our fine wineries, microbreweries, farm-to-table restaurants and agritourism farm and market events. Experience our communities for special occasions like the Moses Lake Spring Fest, Grant County Fair, Grand Coulee Laser Light Show, and any number of celebrations with music, local food, shops, and artists.

Visit all the wonderful towns – from the historic Grand Coulee and Electric City up north, to the funky town of Soap Lake, the rural wineries of the Royal Slope, and the bustling town of Moses Lake boasting over 120 miles of shoreline.

Come relax at a world-class spa and resort or get to rocking at the world-famous Gorge Amphitheatre!

No matter where you go or what you do, prepare to be amazed at the landscape of Grant County, created by volcanoes, chiseled by glaciers, and shaped by great floods. You'll see coulees, lakes, reservoirs, canals,

creeks, and marshes throughout our channeled scablands, peppered with sand dunes, basalt monoliths all edged in columnar basalt cliffs.

Did you know Dry Falls was once four times the size of Niagara Falls? Our high desert plateau landscape is replete with wildflowers in the spring, perfect swimming waters in the summer, busy with harvest in the fall and with the right gear, a great place to hunt, hike and fish in the winter.

Join us all year at any of our great accommodations!



ATTRACTIONS IN GRANT COUNTY

Be sure to visit some of our more popular attractions during your family's next vacation to Grant County.

MOSES LAKE MUSEUM & ART CENTER

(509) 764-3830 401 S. Balsam St. Moses Lake, WA 98837 Mon - Fri 10am-5pm, Sat 10am-4pm, Closed holidays FREE Admission

The Moses Lake Museum & Art Center is dedicated to exploring the human and natural history of the Columbia Basin and celebrating the works of regional artists. They are a not-for-profit institution supported by the City of Moses Lake and museum members. The museum is a program of the City of Moses Lake Parks, Recreation & Cultural Services Department and housed in the Moses Lake Civic Center. Originally founded as the Adam East Museum in 1958, the museum is home to local history exhibits, a fine art gallery, museum store, and a giant Columbian Mammoth metal sculpture.

WANAPUM HERITAGE CENTER

(509) 766-3461 29082 WA 243 Mattawa, WA 99349 www.wanapum.org 8:30am to 4:30pm Mon-Fri, 9am to 5pm Sat-Sun

The Wanapum and Grant PUD have worked together to protect, preserve and perpetuate the natural and cultural resources of the area for over 60 years. Located next to the Wanapum's ancestral village and Priest Rapids Dam, this 50,000 square-foot building is instrumental in perpetuating the importance of the culture, oral histories, traditions and beliefs of the Wanapum for years to come. FREE Admission.

GRANDFATHER CUTS LOOSE THE PONIES

Grandfather Cuts Loose the Ponies is a sculpture of 15

wild horses that has crowned a prominent Central Washington hillside for more than a decade. It's an inspiring sight for travelers along busy Interstate 90 as they enter Grant County from the west. The 200-foot line of life-size charging horses – the creation of David Govedare – captures a mystical spirit from a time when real wild horses roamed the steppes. The scene symbolically recreates the Great Spirit turning loose a herd of wild horses above the Columbia River's Wanapum Pool.

The artwork can be seen from viewpoints along I-90, about two miles east of the Vantage Bridge over the Columbia River. The eastbound off-ramp has a rough path that leads a quarter mile to the wild-horse monument. Westbound traffic has only a distant view. Make a 10-mile loop by driving down to the freeway exit at the east end of the Vantage Bridge, then drive east to the George exit to turn ground.

GRANDFATHER CUTS LOOSE THE PONIES



THE GORGE AMPHITHEATRE

(509) 785-6262 754 Silica Rd. Quincy, WA 98848 www.georgeamphitheatre.com Early Spring - Late Fall

The Gorge Amphitheatre is a 20,000-seat concert venue located above the Columbia River Gorge in George, Washington. Administered by LiveNation, it is considered one of the premier and most scenic concert locations in North America and the world. The venue offers sweeping and majestic views of the Columbia River, as well as extreme eastern Kittitas County and extreme western Grant County.

GRAND COULEE DAM & LASER LIGHT SHOW

(509) 633-9265 pninfo@usbr.gov

The laser light show is held nightly at Grand Coulee Dam starting the Saturday of Memorial Day Weekend through September 29th. The show lasts about 36 minutes and is free of charge. The best location to watch the laser show is from the visitor center at the dam and from the park below the visitor center. An outdoor sound system is provided. Show times are:

Memorial Day Weekend - Sat. to July 31st 10:00pm

August 1st to August 31st

9:30pm

September 1st to September 30th

8:30pm

Grand Coulee Dam is truly magnificent to behold. Built from 1933 to 1975, it is 550 feet tall, from the 500 foot wide polished granite base to the 30-foot wide crest which supports a paved two-lane road.

When you include the third powerhouse, Grand Coulee



Dam is almost one mile long. There is enough concrete in the Grand Coulee Dam to build a 3,000 mile, 60-foot wide, four inch thick, four lane highway from Los Angeles to New York City!

The Visitor Center is located at the base of the dam, and shows are projected on the dam at dusk. Imagine the Columbia River telling you the story of how and why the Grand Coulee Dam came to be built! This narrated story combines colorful lasers that move across the entire span of the dam, creating magnificent moving images that virtually dance across the spillway. Beautiful music, and an uplifting patriotic finish, provide worthy entertainment for all ages. You can see and hear the program from and around the Visitors Arrival Center. There are viewing bleachers available. Grand Coulee Dam is truly the Eighth Wonder of the World!

DESERT AIRE VISITOR INFORMATION CENTER

1 Desert Aire Dr. Desert Aire, WA 99349 dainfocenter@gmail.com

Home of the "Littlest Chapel and Largest Chair in Grant County."

SURF 'N SLIDE WATER PARK

(509) 764-3842 Corner of Dogwood & 4th Moses Lake, WA 98837 www.mlrec.com (Click on Surf 'n Slide Water Park) Open Memorial Day - Labor Day

The region's premiere outdoor water park, featuring the Flowrider® surfing simulator, 300-foot lazy river, a zero-depth beach and bay area, two 200-foot water slides, Treasure Island water feature, baby octopus slide, one







and three meter diving boards, tube slide, handicapped accessibility, large deck and patio area, two sand volleyball courts, picnic shelter, children's wet sand playground area, full-service concession stand, and more. Family affordable.

GRANT COUNTY FAIRGROUNDS

(509) 765-3581 3953 Airway Dr. NE, Moses Lake 98837 www.gcfairgrounds.com

The Grant County Fairgrounds are home to the annual Moses Lake Spring Festival and Grant County Fair and Rodeo, as well as several large and small events throughout year.

- More than 300 days of sunshine a year
- Over 400 horse stalls / Livestock barns
- 56 full & over 300 partial hook-ups
- Tree-lined campgrounds
- **GRANT COUNTY FAIR** HARRY HAYTER

- Two spacious horse pavilions
- Comfortable indoor venues
- Convenient parking for all groups
- Easy I-90 Access

DRY FALLS VISITOR CENTER

(509) 632-5214 34875 Park Lake Rd NE Coulee City, WA 99115

As the name suggests, Dry Falls no longer carries water, but is a remnant of what was once the largest waterfall known to have existed on earth. Viewing the 3.5 miles of sheer cliffs that drop 400 feet, it is easy to imagine the roar of water pouring over them. (by comparison, Niagara Falls is one mile wide with a drop of 165 feet.)

The falls were created following the catastrophic collapse of an enormous ice-dam holding back the waters of what has been named Glacier Lake Missoula. Water covering 3,000 square miles of northwest Montana, about the

volume of Lake Ontario, was locked behind this glacial dam until the rising lake penetrated, lifted, and then blew out the ice dam. The massive torrent (known as the Missoula Floods) ran wild through the Idaho panhandle, the Spokane River Valley, much of eastern Washington, and into Oregon, flooding the area that is now the city of Portland under 400 feet of water.

Reaching the Dry Falls area, this tremendous force swept away earth and rock from a precipice actually 15 miles south of the falls near Soap Lake, causing the falls to retreat to its present position, now known as Dry Falls. The Falls is said to be a spectacular example of "headward erosion." If this is confusing, given the present topography – it also helps to know the falls are on an ancient course of the Columbia River. The river had been diverted this way by the encroaching glaciers. It returned to its present course as the ice retreated.



BIRD WATCHING IN GRANT COUNTY

Grant County falls in the path of the Pacific Flyway, the migratory path for countless waterfowl. With the abundance of water and habitat, this area is home to a diverse and abundant bird population.

Wildlife viewers can see the birdlife at Grant County's Sun Lakes Wildlife Area, one of several in the Columbia Basin used by millions of waterfowl, raptors, songbirds, and others for resting and feeding on their annual migrations along the Pacific Flyway.

You'll see Canadian geese, mallards, redheads, canvasbacks, ruddy ducks, ringnecks, gadwalls, blue and greenwing teal, shovelers, pintails, goldeneyes, and wood ducks. You may also find shorebirds, terns, pelicans, sandhill cranes, swans, gulls, brewers, red-winged, and yellow-headed blackbirds, killdeer, meadowlarks, prairie falcons, red-tailed and Swainson's hawks, golden

eagles and colonies of burrowing owls. Bald eagles and Peregrine falcons are sometimes seen.

COLUMBIA NATIONAL WILDLIFE REFUGE


(509) 488-2668 51 S. Morgan Lake Rd. Othello, WA 99344 bwash@fws.gov fws.gov/Refuges/Columbia

Nearby Columbia National Wildlife Refuge is a scenic mixture of rugged cliffs, canyons, lakes, marshes, and arid sagebrush grasslands. The favorable mixture of lakes and surrounding irrigated croplands, mild winters,

and the refuge protection, attracts more than 150,000 migrating and wintering mallard ducks, Canadian geese, and other waterfowl, including tundra swans. In the spring and fall, large numbers of Sandhill Cranes use the area as a resting stop on their migratory journeys.

Over 200 different bird species have been observed at the refuge. Seahawks, owls, raven, and cliff swallows reside in the cliff areas. Local wetlands provide shelter for herons, American avocets and other shorebirds. Pheasants, quail, and magpies are found in the upland areas. When spring moisture is sufficient, refuge uplands bloom with wildflowers.







OTHELLO SANDHILL CRANE FESTIVAL

(509) 989-5606 or Toll-free (866) 726-3445 www.othellosandhillcranefestival.org

The 2023 Othello Sandhill Crane Festival is scheduled to be held March 24-26, 2023. Check out their Facebook page for updates, arts & crafts, photo contest, virtual auction, T-shirt sales, and soon to be virtual or in-person Festival with guests speakers.

GRAND COULEE DAM AREA CHAMBER OF COMMERCE

(509) 633-3074 www.grandcouleedam.org Banks Lake and Lake Roosevelt host an abundance of waterfowl. You can watch raptors, bald eagles and turkey buzzards, as well as many other bird species.

HANFORD REACH NATIONAL MONUMENT

www.fws.gov/hanfordreach

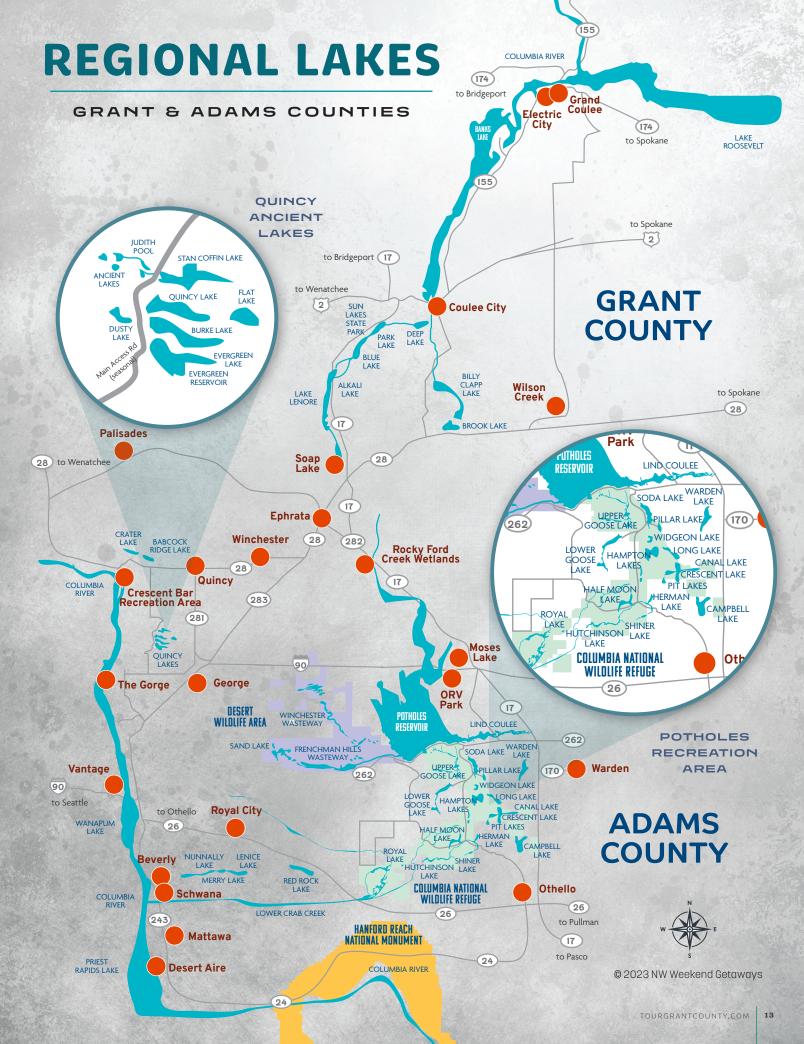
The undeveloped land and protected semi-arid areas of the Hanford Reach provides nest sites and food for three species of migratory buteo hawks: Swainson's, red-tailed, and ferruginous. Approximately 238 species of birds have been documented on or near the Monument, 36 of which are common and 40 which are accidental visitors. The Hanford Reach National Monument provides habitat for year-round residents, migratory species that breed

on the site, winter residents, and migrants that pass through traveling to or from breeding grounds. The large tracts of untouched mature sage brush and bunchgrass, becoming rarer, have proved to be a lifesaving habitat for many species. The Reach includes 50 miles of protected Columbia River habitat.

Riverine habitat along the Hanford Reach is used extensively by wintering waterfowl and the island habitats for nesting. Great blue herons, great egrets, black-crowned night-herons, and other water-related birds have been noted using the river corridor and islands. Double crested cormorants and American white pelicans also are seen here. Grant County is one of the largest birding areas left in America due to its tracts of protected wildlife areas.







REGIONAL LAKES IN GRANT COUNTY

The Columbia River is our beautiful blue border to the north and west.

Rambling wheat fields line our eastern edge while the Columbia National Wildlife Refuge and Hanford Reach define our southern lines. Add the Columbia River to Grant County's 144-plus lakes and you have the state's most popular fishing destination. Sixty-three percent of all freshwater licenses bought by anglers head to the state's Region II. Most of those waters are in Grant County.

FISHING & BOATING

Banks Lake is one of the premier spots for fishing and boating in Central Washington. At over a mile wide in spots and nearly 30 miles long, the lake provides over 27,000 acres of fishing for many anglers – from bass to walleye – and everything between. Fishing on Banks Lake is open year round, and bass or walleye tournaments are held regularly during spring, summer, and fall seasons.

For more information on Banks Lake tournaments, please visit www.tourgrantcounty.com and click on "Calendar of Events." Crescent Bay Lake, near the City of Grand Coulee, features a variety of perch, crappie, walleye, whitefish, and large and smallmouth bass. Nearby Sun Lakes State Park has fishing and resort areas such as Vic Meyer's Park and Blue Lakes or Deep Lake, known for rainbow, mackinaw and kokanee.

The Quincy Wildlife Area Lakes, including the walk-in Dusty Lake, Burke, Quincy, Stan Coffin, Evergreen Reservoir, and many small pothole lakes, are great for rainbow trout. Some also have bass and bluegill. Most of these lakes traditionally open on March 1st for an early jump on the trout season.

The pristine Columbia River at the Hanford Reach is one of the most heavily used sport fishing areas in the state with more than 50,000 visits. Anglers seek fish that spawn and migrate through the Reach like fall Chinook salmon, steelhead, sockeye salmon, coho salmon and summer Chinook salmon. Resident fish such as sturgeon and bass are sought as well.

This is the last section of the Columbia River main stem where salmon build spawning nests. Fall Chinook salmon weigh 15 to 50 lbs. and retain their high quality flesh throughout their 390 mile journey from the ocean. These upriver brights are prized by sportsmen. Almost all fall Chinook harvested are spawned in the Hanford Reach.

Just north of Soap Lake, Lake Lenore is home to the very rare cutthroat Lahontan trout (10 lbs. and larger) and is

great for fly fishing. Rocky Ford Creek features magnificent fly fishing for rainbow trout only (occasionally over 10 lbs). Nearby Blue Lake offers three resorts and great rainbow trout fishing.

With year-round fishing, Moses Lake has good catches on rainbow trout up to 17 inches, abundant walleye, and a large population of 2 to 3 pound lake whitefish. Moses Lake is also home to walleye and the Moses Lake Walleye Classic held each summer.

The Columbia River is open year-round, and some of the best fishing and hunting areas in the region are found on the waters and shorelines managed by Grant PUD.

The Mid-Columbia River is one of the prime fisheries in the United States, with annual migrations of salmon and steelhead, as well as resident fish, including sturgeon, bass, walleye, trout, yellow perch, crappie, sunfish, and more. Most of the recreation sites have great spots for shoreline fishing and hand launching canoes and kayaks. We also have a number of boat launches up and down the river.

Grant PUD invests millions of dollars each year into programs that help bolster fish populations on the Columbia River and preserve and protect fish and wildlife habitat. Visit www.grantpud.org/visit-us to learn more.

O'Sullivan Dam is the longest earthen dam in the United States and holds Potholes Reservoir just south of Moses Lake. Whether your interest is in crappie, perch, bluegill, walleye, trout, or smallmouth and largemouth bass, the

28,000 acres of the Potholes Reservoir have it all. 50,000 trout have been released at the reservoir each of the last 14 years through a net pen cooperative project with the Washington Department of Fish and Wildlife (WDFW).

The Potholes Reservoir, O'Sullivan Dam and the Columbia Wildlife Refuge are all in close proximity to one another. A large host of lakes surrounding the O'Sullivan Dam area including Blythe, Canal, Heart, Corral, Falcon, Goldeneye, Warden, Virgin, Heron, Windmill, Soda, Upper and Lower Goose and others, are all well stocked with rainbow trout. The Goose Lakes are good for bass and are touted as good rainbow lakes. Several lakes are grouped together in the Columbia National Wildlife Refuge, including Halfmoon, Marco Polo, Morgan, Shiner, Hutchinson, Herman, McMannaman, Quail, and others. Look for rainbow and spiny rays in most lakes.

FISHING TOURNAMENTS

wdfw.wa.gov

Many of the fishing tournaments are open to the public. Some are small fishing club events only for club members. Grant County's walleye tournaments are all open to the public and start the first weekend in May beginning with the Rod Meseberg Spring Walleye Classic.

Call (509) 346-2651 for information. For dates and complete information on the Grant County Walleye tournaments and the Washington Walleye Circuit visit spokanewalleyeclub.com





HUNTING

More than 150,000 waterfowl, primarily Canadian geese and mallard ducks, traverse Grant County in their annual migration on the Pacific Flyway, making bird and waterfowl hunting very popular.

The regular waterfowl seasons vary, but generally run from mid-October into late January. Waterfowl can be hunted throughout Grant County. Irrigated farm lands provide the necessary food, cover, and water. It is estimated that there are ten times as many ducks in the Basin now as there were before the irrigation water began to flow.

Grant County also boasts an annual pheasant hunting harvest of approximately 18,000 birds, which is double the harvest of Adams, Benton, and Franklin counties combined, and more than Whitman or any other Washington County.

The Royal Hunt Club offers access to farm land at a reasonable rate. This non-profit group uses its funds to enhance youth activities in the Royal City area. This land is best for pheasant and goose hunting.

Quail is one upland bird species that is doing well in eastern Washington and is often overlooked by hunters. Hunters enjoy turkey and deer hunting in Grant County,



and can also hunt pheasant, chukar, quail and deer on the Wahluke Slope which is managed by WDFW.

While the general trend across Washington is a declining mule deer population, Grant County has shown an increase in mule deer numbers. This is due in large part to the efforts of David Stevens, who has replanted 3,400 acres of sagebrush in cooperation with the state of Washington creating the Wilson Creek Private Wildlife Management Area. Washington's most prized mule deer permit hunting area is Desert Unit 290, south of I-90 near Moses Lake.

For a complete list of fishing and hunting guides, please visit **www.tourgrantcounty.com**

AQUATIC INVASIVE SPECIES

Visit www.grantpud.org for more information

Be on the look out for these aquatic invaders!

NORTHERN PIKE

Northern pike are a non-native, highly invasive predator that has become established on the Pend Oreille River in northeast Washington. They are considered a serious threat to both native and preferred non-native fish species. Their voracious appetite for other fish and prolific spawning habits represent a potential for great ecological and

economic damage, not just in northeast Washington but throughout the region. If you see one, do not release it and contact WDFW.

ZEBRA AND QUAGGA MUSSELS

Zebra mussels are relatively small (typically the size of an adult fingernail) with thin shells of variable coloring, often with stripes or zig-zag patterns. They are triangular in shape, and sit flat on ventral side. Quagga mussels are usually light tan to almost white, with narrow stripes, fan shaped, and rounded, and typically larger than the zebra mussel. They can clog pipes and mechanical systems of industrial plants, utilities, locks, and dams.

EURASIAN WATERMILFOIL

Eurasian watermilfoil is a submersed plant that grows in a variety of still and flowing freshwater bodies. It can tolerate a range of salinity, acidity, and temperature. Watermilfoil forms dense mats that shade native aquatic plants, inhibit water flow, and hamper recreation

NEW ZEALAND MUD SNAIL

New Zealand mud snails are considered a high invasive threat to freshwater and brackish water environments. They can dominate river and lake bed habitat by achieving densities of more than 100,000 per square meter. They out-compete native aquatic snails and insects that other species depend on for food.





Powering our way of life.



One of the great things about golfing in Grant County is the year-round availability of most of the courses.

Some courses are open 365 days a year. The constant sunshine and the abundant beauty are also a plus. The fun of playing golf upon these acres of landscaped greens below the colorful basalt walls or in the midst of the desert steppe terrain on a lake shore is an experience not to be missed. Golfing in Grant County is also very affordable, with some green fees as low as \$10 – which is often good for the entire day.

DESERT AIRE GOLF COURSE

(509) 932-4439 504 Clubhouse Dr. SW Desert Aire WA 99349 www.daoa.org

The warm dry climate of Desert Aire presents an inviting opportunity for outdoor living and activities almost every day of the year. The 18-hole Championship Golf Course

belongs to all the owners at Desert Aire. Special programs are designed for all player levels. Recent renovations around the course and pro shop are outstanding.

SAGE HILLS GOLF CLUB

(509) 349-2603 10400 Sagehill Rd SE Warden, WA 98857 www.sagehills.com

Located near the town of Warden, Sage Hills Golf Club has been described as "an oasis in the desert" due to the lovely trees and sage visible throughout the course. This facility brags that "they never have temporary greens." This championship course offers 4 sets of tees and open fairways. RV hook-ups are available next to the clubhouse. Every October, Sage Hills hosts the Eastern Washington Open, attracting professional golfers from all

over the world. In April, the Fisherman's Open is a longstanding tradition.

CRESCENT BAR RECREATION AREA GOLF COURSE

(509) 754-5002 8894 Crescent Bar Rd NW Quincy WA 98848 www.grantpud.org/recreation

Located on an island in the Columbia River, this stunning 9-hole 3,034-yard course, with two sets of tees at each hole, has beautiful basalt cliffs to the east and a view of the Colockum Ridge across the Columbia River to the west. Surrounded on three sides by the Columbia, there is ample water and irrigation facilities to ensure lush and vibrant greens and fairways.



SUNSERRA AT CRESCENT BAR

(509) 787-4156 23572 Sunserra Loop NW Quincy, WA 98848 www.sunserra.com

Every hole at this 9-hole, Par 3 course plays like the approach shot at a PGA tour event. Large, undulating greens are guarded by bunkers and water hazards. Each hole provides a breathtaking view of the Columbia. Many people say this is one of the best Par 3 courses they've ever played!

MOSES POINTE GOLF RESORT

(509) 764-2275 4524 Westshore Dr. Moses Lake, WA 98837 www.mosespointe.com

Moses Pointe Golf Resort is a real gem and hailed as "an outstanding golf course" by Golf Digest. Located on a high point of the western shore of Moses Lake, the course features commanding views of both the lake and the mountains, and offers a great round of golf for players of all skill levels.

MOSES LAKE GOLF CLUB

(509) 765-5049 1373 Rd F.2 NE Moses Lake, WA 98837 www.moseslakegolfclub.com

Moses Lake Golf club is a semi-private course known for its plush fairways and well groomed greens. It's easy walking on this lush course! Since 1951, they've hosted numerous WSGA and PNGA events.

COLOCKUM RIDGE GOLF COURSE

(509) 787-6206 17056 Road 5 NW Quincy, WA 98848 www.colockumridgegolf.com

Colockum Ridge Golf Course offers an 18-hole golf experience, and is the Columbia Basin's premier destination for

value-priced public golf. Golfers of all levels will find a course suitable for walking or riding, coupled with subtle challenges and scenic beauty. A fully stocked pro shop and mouth-watering meals complete the total package at Colockum Ridge.

BANKS LAKE GOLF COURSE

(509) 633-1400 19849 Ludolph Rd Electric City, WA 99123 www.bankslakegolfcourse.we.com

The 18-hole public Banks Lake Golf Course (located on Airport Road outside Grand Coulee) is surrounded by the beautiful shores of Banks Lake and colorful coulee basalt rock walls

THE LEGACY RESORT AT FRENCHMAN HILLS

(509) 346-9491 7037 Highway 262 SE Othello, WA 99344 www.thelegacyresortwa.com/legacy-golf-course

This current 9-hole with par 33, 2,400 yard challenging course features generous tree-lined traditional fairways, immaculate greens and panoramic mountain and water views. With over a dozen bunkers and water hazards, strategic course management is a must. A café and RV camping are available. Recently expanded to 18-holes. A restaurant on the course is open to the public.

OASIS PARK GOLF COURSE

(509) 754-5102 2541 Basin St SW Ephrata, WA 98823 www.oasisrvandgolfresort.com

This 9-hole course features 930 yards of golf from the longest tees with a par of 27, and is located in the middle of an RV Park. One greens fee for all day play.





ROYAL GOLF COURSE

(509) 346-2052 13702 Dodson Rd S. Royal City, WA 99357 www.royalcitygolf.com

The fast greens and hilly terrain make this a highly rated regulation 9-hole course. This course only has a few trees that can alter your shots, but a defined cut of rough bordering all its fairways. Each Monday, a special discount rate will allow you to play as many holes as you can for the entire day.

LAKE VIEW GOLF COURSE & COUNTRY CLUB

(509) 246-0336 19547 Golf Club Rd NW Soap Lake, WA 98851

A 18-hole, 6,638 yard, demanding link-style course with tree-lined wide open fairways and water hazards.

VIC MEYERS CLASSIC AT SUN LAKES

(509) 632-5738 34228 Park Lake Rd NE Coulee City, WA 99115 www.sunlakesparkresort.com

Marvel at panoramic views and towering basalt cliffs while playing the "Scottish Links" style course in a spectacular desert setting! Open March-October.

LAVA LINKS DESERT GOLF

(509) 632-5738 2nd & Canna SE Soap Lake, WA 98851 tourgrantcounty.com/directory/lava-links-desert-golf



COLUMBIA BASIN

A journey through Northern Grant County - 114.7 miles

At the turn of the century, an unknown traveler on the Great Northern Railway stopped at Beasley Springs and climbed Beasley Hill. To the north he saw what is now Soap Lake, and imagined Jerusalem. To the east, across the desert panorama toward Moses Lake, he saw the Dead Sea. Where he stood was land similar to Bethlehem and he called it, Ephrata, the ancient biblical name for Bethlehem

1. EPHRATA

Ephrata is the first step on your journey through Northern Grant County. Downtown Ephrata features a beautiful outdoor meeting place, Sun Basin Plaza. This park rests on the site of a disastrous fire, which destroyed a restaurant and newspaper office in the late 1980s.

Ephrata celebrates summer every June with the annual Sage-n-Sun Festival. This event features a fun run, live entertainment, food and craft booths, a classic car show, and parades. The city boasts ten lighted tennis courts and five city parks. In June through Labor Day, Ephrata's City pool, "Splash Zone," opens, and features the 251-foot "Scream-N-Red" slide. The Basin Summer Sounds Music Festival is the 3rd weekend in July. Enjoy eclectic tunes from jazz to rock-n-roll to folk music. The Children's Music education allows kids to experience different instruments.

2. EPHRATA CHAMBER OF COMMERCE VISITOR INFORMATION CENTER

(509) 754-4656 112 Basin Street SW Ephrata, WA 98823 ephratawachamber@gmail.com www.ephratawachamber.com

3. QUINCY VALLEY CHAMBER OF COMMERCE

(509) 787-2140 115 "F" Street SW Quincy, WA 98848 www.quincyvalley.org

According to Indian legend, "Quincy Flats" was once a lake. Glacial floods deposited thousands of cubic yards



of volcanic soil of which 25 cubic miles was deposited in the 250 square miles of the Quincy Basin. The arid land of this region was used solely for cattle and horse ranges in the late 1800s by Lord Thomas Blythe, a Scottish nobleman.

Today, Quincy is a highly productive agricultural area with 200,000 irrigatable acres under production. The fertile soil and ideal climate conditions make it possible to grow a variety of crops! Potatoes, apples, wheat, alfalfa, corn, vegetable crops for food and seed are a few of the major crops grown in the Valley. The economy of the Quincy Valley is based largely on agriculture, with several processing plants, packing houses and light industry in the area.

Quincy is a relatively new community with the advent of irrigation and a sense of friendliness, progressiveness and community spirit. On the second Saturday of each September, a celebration is held called "The Farmer Consumer Awareness Day." There are free bus tours to local farms, dairies, orchards, processing plants, and packing houses.

The community celebrates their past by painting murals of actual old historic photos on the sides of buildings in and around downtown. Be on the lookout for some of these as you drive along Hwy 28 from the Aquatic Center to the downtown corridor.



4. ERRANT CELLARS

(509) 289-9660 15 B St. SE Quincy, WA 98848 errantcellars@gmail.com www.errantcellars.com Open May-Sept, Saturday-Sunday, 1 to 6pm Oct-April, Saturdays 1 to 5pm

Errant Cellars was born out of a passion for wine that led to years of study and first hand experience in the wine industry. The owner believes that wine making is a perfect mixture of art and science, a combination that keeps the winery and wines alive and changing. They follow the philosophy that "Good grapes produce good wines" is their philosophy. For this reason, they select their fruit from a variety of choice vineyards located in Central Washington.

5. JONES OF WASHINGTON WINERY

(509) 787-8108 1004 F Street SW Quincy, WA 98848 Tasting: Summer Sat - Sun, 12pm to 5pm www.jonesofwashington.com


6. WHITE HERON CELLARS

(509) 797-9463
23832 Fine Wine Rd NW Quincy, WA 98848
Open Thurs - Mon, 11am to 6pm
info@whiteheronwine.com
www.whiteheronwine.com

7. CRESCENT BAR RECREATION AREA

(509) 754-5002 8894 Crescent Bar RD NW Quincy WA 98848 grantpud.org/recreation

Located on an island in the Columbia River, this stunning 9-hole 3,034-yard course, with two sets of tees at each hole, has beautiful basalt cliffs to the east and a view of the Colockum Ridge across the Columbia River to the west. Surrounded on three sides by the Columbia, there is ample water and irrigation facilities to ensure lush and vibrant greens and fairways.



8. BEAUMONT CELLARS WINERY

(509) 787-5586 8634 Road U NW Quincy, WA 98848 www.beaumontcellars.com

9. QUINCY / ANCIENT LAKES WILDLIFE AREA SPUR DRIVE

8.0 miles round trip

The Washington Department of Fish & Wildlife (WDFW) gravel road into the wildlife area is accessible only from the 5 NW entrance and is open to vehicles from March 1st (subject to road conditions) through September 30th. There are several marked parking areas, camping areas, boat ramps and outhouses that are accessible from the four mile long gravel access road. The road is traditionally closed to motor vehicles Oct. 1st through Feb. 28th during hunting season. Foot traffic is allowed year-round.

FISHING AND WILDLIFE

The Quincy/Ancient Lakes are excellent for wildlife viewing and offer great fishing opportunities. The lakes are an interesting stop for bird-watchers. Waterfowl, pelicans, and Great Egret spend their summer months at the wildlife area. In the fall and winter, thousands of waterfowl use the lakes and wetlands interspersed with basalt outcroppings and pillars as a stopover on their migration route.

Birds: Birds of Prey, Eagles, Shorebirds, Songbirds, Upland Birds, Wading Birds, and Waterfowl. Mammals: Deer and Small Mammals. Other: Butterflies, Reptiles/Amphibians, and Wildflowers. From "U" NW turn right at (Public Fishing/Hunting Sign) onto Main Access Rd. and go to gate. Continue on Main Access Rd. down into the canyon and watch for the Ancient Lake Parking on your right.

TRAILHEAD TO THE ANCIENT LAKES AREA

www.wta.org

Spring is the best time to hike Ancient Lakes - it is usually sunny, warm weather and the wildflowers are in bloom. Start your hike just past the gate at the Ancient Lakes Trailhead parking lot. Just short of a mile, you will curve off the trail to the left toward Ancient Lakes (going straight will take you to Dusty Lake, another wonderful destination). This trail will take you into the coulee and to the lakes. Make sure to save time to explore the entire lake basin. This wetland area provides habitat for many species of birds and mammals. And it's entertaining to watch the swallows flit in and out of the basalt cliffs. The lakes are in an area that receives runoff from local agricultural fields, and packing in your own water is strongly recommended.

Continue on Main Access Rd., the first lake you come to is Stan Coffin Lake on your left. The next lakes are Quincy and Burke Lakes. To the right are Ancient and Dusty Lakes that are not visible from the road. After passing Burke Lake the road will curve right and take you across the earthen dike



dam and around Evergreen Reservoir. As you cross the dam to your right is a large canyon with basalt cliffs opening down toward the Columbia Gorge offering a beautiful view of the water below.

About half way across the dam is a pull-off area. Continue on Main Access Rd. to the east gate to two parking areas, outhouses and boat ramps on the east ends of Burke Lake and Babcock Reservoir.

THIS ENDS THE QUINCY / ANCIENT LAKES SPUR DRIVE.

Continue on 5 NW to Hwy 281.

10. THE GORGE AMPHITHEATRE

(509) 785-6262 754 Silica Rd. Quincy, WA 98848 www.georgeamphitheatre.com Early Spring - Late Fall

The Gorge Amphitheatre is a 20,000-seat concert venue located above the Columbia River Gorge in George, Washington. Administered by LiveNation, it is considered one of the premier and most scenic concert locations in North America and the world. The venue offers sweeping and majestic views of the Columbia River, as well as extreme eastern Kittitas County and extreme western Grant County.

11. CAVE B ESTATE WINERY & RESORT

(509) 785-3500 348 Silica Road, Quincy, WA 98848 www.caveb.com



12. FRENCHMAN COULEE / FEATHERS / WANAPUM LAKE

The Old Vantage Hwy leads you past the Feathers climbing area and ends here covered by water backed up by Wanapum Dam. This is a good spot to stop and relax, take a stroll along the lake and enjoy the scenic splendor of this majestic canyon.

13. VANTAGE VIEW POINT

From this View Point you can see south to Vantage Bridge, and north up the majestic Columbia River Gorge. On the ridge across I-90 to the south you can see the "Grandfather Cuts Loose the Ponies" sculpture depicting the first horses on earth. You will get a closer look at these horses later in this Daydrive.



GEORGE

ACCOMMODATIONS

M-MOTEL H-HOTEL B-BED & BREAKFAST

Microtel by Wyndham 224 Bing Ave. George 98848 (509) 797-2-70 mtl.frontdesk@gmail.com

| Lodgin | ATARE RATE P | units per | Weeping Weeping | Rooms | Free Br | se chast | ri Microw | avelfridd ^e Vitcher | swifthit Swifthit | 134° B | each a Suite Shuttle | Televisis | ar Kidhie | ndH Petrie | Spalman Spalman | Sage Self | ices Center Snoke | hortin | the by | Room | Ervice Laundry |
|---------|--------------|-----------|--------------------|-------|---------|----------|--------------|-----------------------------------|-------------------|--------|-------------------------|-----------|--------------|---------------|-----------------|-----------|-------------------------|--------|--------|------|-------------------|
| H 63 | | | х | X | Х | Х | Х | Х | | | | Х | X | Х | | Х | Х | Х | Х | Х | VX |



14. GINKGO PETRIFIED FOREST

Interpretive Center (509) 856-2290 Wanapum Recreation Area (campground, boat launch, day use area) (509) 856-2700

This is one of the most unusual fossil forests in the world. In this area that was once lakes and swamps, over 200 species of trees have been identified. Trees from upland regions were swept down river, became waterlogged, sank, covered with molten lava, and finally sealed in an undamaged state.

Silica in the ground water replaced the cell structure of the wood so perfectly that the structural details are accurately preserved. Erosion, near the end of the last ice age, stripped away some of the surface material, exposing the petrified logs that are seen today.

15. SAND HOLLOW CAMPGROUND

www.grantpud.org/recreation

Sand Hollow Campground, located near Vantage just south of I-90 off Highway 243 on the Grant County side of the Columbia River, is operated by Grant PUD. Sand Hollow is a great location for tent camping and has a popular sandy beach shoreline. Amenities include a dayuse picnic area, 10 primitive walk-in camping sites, 30 semi-primitive vehicle access camp sites, gravel access roads and four double vault toilets. The campground is open year round with a \$15 per night fee.

16. WANAPUM DAM VIEW POINT

www.grantpud.org/recreation

From this View Point you can see the Wanapum Dam that

stretches across to the west side of the Columbia River. The river flows south to your left.

17. GRANT COUNTY PUD VISITORS CENTER AT WANAPUM DAM

(509) 793-1501 14352 WA-243 Beverly, WA 99321 www.grantpud.org/recreation Open Daily 9am-4pm, Closed weekends Oct.- April

The Grant PUD Visitor Center and its main exhibit, Experience the Power of the Columbia River, offers free fun for the whole family with plenty of hands-on activities and exhibits so visitors can learn how Grant PUD operates its dams on the Columbia River. The Grant PUD Visitors Center is located near Wanapum Dam about 7 miles south of I-90 off Highway 243 in Grant PUD's Hydro Office Building. The many interactive features within the 2,000 square foot facility allow visitors to see how the Columbia River shaped Grant County.

18. WILD HORSE MONUMENT / VISTA VIEW POINT

On the eastern ridge, high above the free-way filled with cars and trucks, you can see the sculpture of wild horses called, "Grandfather Cuts Loose the Ponies," by sculptor David Govedare, depicting the first horses on the earth. Vista View Point offers a great panoramic view of Wanapum Lake and the gorge below.

19. GEORGE / MARTHA'S INN

In the 1900s, an entrepreneur wanted to create a town right in the middle of Washington State, so this town was built where there was previously only sagebrush and sand. On July 4, 1957 Governor Rosellini planted the first cherry tree there and the town was renamed "George" after President George Washington.

THIS COMPLETES THE COLUMBIA BASIN DRIVE.





HANFORD REACH NATIONAL MONUMENT

SADDLE MOUNTAIN NATIONAL WILDLIFE REFUGE



HANFORD REACH NATIONAL MONUMENT

Saddle Mountain National Wildlife Refuge - 178.8 miles

Welcome to the Hanford Reach National Monument—one of two national monuments managed by the United States Fish and Wildlife Service. Protected by a Presidential proclamation in 2000, it is a place of sweeping vistas and stark beauty, of towering bluffs and delicate flowers. Wildlife abounds in this harsh landscape—rare is a trip along the river that doesn't produce mule deer, coyotes, bald eagles, great blue herons, or white pelicans. Large elk herds hide in the canyons, and porcupines are a common sight. Rare plants defy the drought, wind and heat. Beautiful spring wildflower displays delight the visitor who ventures into the field.

The Monument is also a reminder of our history. Plutonium reactors stand along the river, remnants of WWII and the Cold War. Plutonium from B Reactor fueled "Fat Man," the atomic bomb dropped on Nagasaki, Japan, on August 9, 1945. No longer in production, these reactors are now being dismantled, and the lands and waters cleaned. Whether you're interested in history, sightseeing, wildlife,

TOURGRANTCOUNTY.COM

hunting, fishing, or just enjoying a bit of time away from the bustle of everyday life, the Hanford Reach National Monument has something to offer everyone. However, don't expect a lot of visitor facilities and amenities—they don't exist. You'll be experiencing the Monument on its own terms, so be sure and come prepared.

SAND HOLLOW CAMPGROUND

www.grantpud.org/recreation

This campground is operated by Grant PUD and located near Vantage just south of I-90 off Highway 243 on the Grant County side of the Columbia River. Sand Hollow is a great location for tent camping and has a popular sandy beach shoreline. Amenities include a day-use picnic area, 10 primitive walk-in camping sites, 30 semi-primitive vehicle access camp sites, gravel access roads and four double vault toilets. The campground is open year round with a S15 per night fee.

1. WANAPUM DAM VIEW POINT

You can see the Wanapum Dam below that stretches across to the west side of the Columbia. The mighty river flows south to your left.

2. GRANT COUNTY PUD VISITORS CENTER AT WANAPUM DAM

(509) 793-1501 14352 WA-243 Beverly, WA 99321 www.grantpud.org/recreation

Its main exhibit, "Experience the Power of the Columbia River," offers free fun for the whole family. The hands-on activities and exhibits help visitors learn how Grant PUD operates its dams on the Columbia River. The Visitors Center is located near Wanapum Dam about 7 miles south of I-90 off Highway 243 in Grant PUD's Hydro Office Building. There are many interactive features within the 2,000 square foot facility that allow visitors to see how the Columbia River shaped Grant County.



3. BEVERLY DUNES ALL-TERRAIN VEHICLE RECREATION AREA

The dunes are open to the public 24 hours a day, 7 days a week. Please read the rules and regulations listed on the notice board before participating.

4. MILBRANDT VINEYARDS

www.milbrandtvineyards.com Info@milbrandtvineyards.com

Known a some of the best growers in the state, the twelve vineyards of the Wahluke Slope are celebrating decades of world-class wine production.

5. GINKGO FOREST WINERY

(509) 932-0082 22561 Rd. T.7 SW, Mattawa, WA 99349 1½ miles North of Mattawa/Riverside of Hwy 243 www.ginkgowinery.com

The wide array of Ginkgo Forest wines provides consumers with options to enjoy for all occasions and lifestyles. Whether it's in the tasting room, on a tour of our vineyard and winery, or at special events outside the winery, learning from each other enhances the experience.

6. MATTAWA

Located 15 miles south of I90 on SR243 www.cityofmattawa.com

First established in 1909, and then incorporated in 19538, this community overlooks the Columbia River and vast acres of agricultural activity.

7. DESERT AIRE

www.DAOA.org

Established in 1970, this rural village celebrated its 50th Anniversary in 2020. Located 20 miles south of 190 on SR243, a growing number of full-time owners and recreational users come for the "Fun in the Sun" year round. Amenities include an 18 hole championship golf course open to the public year-round, an upgraded RV resort large enough for the big rigs, and direct access to the Columbia River through the Priest Rapids Recreation Area Marina for water sports and fishing, hunting, hiking the trail system and camping.

8. PRIEST RAPIDS RECREATION AREA

www.grantpud.org/recreation Open Year Round

The Priest Rapids Recreation Area (PRRA) near Desert Aire is operated by Grant PUD and includes a three-lane boat launch, a three-mile shoreline trail, designated swimming area and a 14-site campground. The campground has irrigated lawn, picnic tables and a vault toilet. Campsites can be reserved May through October for \$15 a night. The Priest Rapids Recreation Area is located on the Columbia River in Grant County, along the shoreline adjacent to the communities of Desert Aire and Cox's Landing, 22 miles south of 1-90 on Highway 243.

9. WANAPUM DAM HERITAGE CENTER

(509) 766-3461 29086 Washington 243 Mattawa, WA 99349 www.grantpud.org/recreation or www.wanupum.org

For more than 60 years, Grant PUD and the Wanapum

have worked together to protect, preserve and perpetuate the natural and cultural resources of the Priest Rapids Project. In 2012, Grant PUD and the Wanapum broke ground on a new, 50,000 square-foot Wanapum Heritage Center. Located near Priest Rapids Dam off Highway 243 about five miles south of Mattawa, projects implemented at this new building will perpetuate the importance of the culture, traditions and beliefs of the Wanapum for years to come. Admission is free.

10. B REACTOR

While not actually part of the Monument, the B Reactor lies just outside its boundaries. Nine reactors eventually were built on the Hanford Nuclear Reservation in response to various world events (e.g., the launching of Sputnik by the Soviet Union). B Reactor was the first—there was no A Reactor at Hanford—and was built as part of weapons development in World War II and in response to concerns over German development of nuclear capability (later learned to be unfounded). Built in just 13 months, B Reactor was the first full-scale reactor in the world, producing weapons-grade plutonium. Plutonium from the B Reactor was used in the world's first nuclear explosion, July 16, 1945, at the Alamogordo Bombing and Gunnery Range in New Mexico.

B Reactor plutonium was used in the "Fat Man" bomb dropped on Nagasaki, Japan, on August 9, 1945. Fat Man, exploding in a 20 kiloton blast, devastated more than two square miles of the city and caused approximately 45,000 immediate deaths and as many as 150,000 total. Japan sued for peace five days later. Because of its historical importance and contributions to world events, there is a significant movement to preserve this

WANAPUM DAM VIEW POINT



landmark. Possible uses, if preserved, could include opening it to the public as a museum or visitor center and/or using it as a teaching tool for the destructive power of nuclear bombs.

HANFORD REACH NATIONAL MONUMENT / SADDLE MT. WILDLIFE REFUGE KIOSK

11. SADDLE MOUNTAIN SUMMIT KIOSK

The view of the Hanford Reach from the summit is spectacular and well worth the drive. (there are no facilities at the summit).

12. SADDLE MOUNTAIN SUMMIT

Road to the summit is gravel and rough pavement with potholes. The road is narrow and needs to be driven slowly for the 5.3 miles to the summit. There are no turnarounds on this drive and so it is not recommended for motor homes or other large vehicles. The view of the Hanford Reach from the summit is spectacular and well worth the drive. (there are no facilities at the summit).

RARE PLANTS

A total of 127 populations of 30 rare plant taxa have been documented to occur on the Hanford Site. A majority of these populations and taxa occur on the Monument. In addition, 3 taxa (two species and one variety) had not previously been described and are considered "new" to science; Eriogonum codium (Umtanum Ridge desert buckwheat)—a Federal Candidate Species for Threatened and Endangered listing, Physaria tuplashensis (White Bluffs bladder-pod), and Astragalus conjunctus var. rickardii (Rattlesnake mountain milk-vetch).

Many of these populations of plants are endemic to the area; several were not previously known from Washington State, or otherwise of botanical interest and potentially of conservation and management concern.

Little is known about the ecology, requirements or population dynamics of these species. Fire may be one of the greatest threats to many of these plants, mortality of Umtanum Ridge desert buckwheat was documented following a 1997 fire. There are currently no federally listed plants on the Monument.

13. WHITE BLUFFS KIOSK

The entire Monument is closed from two hours after support to two hours before suppose

ATTENTION: Please be aware that the White Bluffs boat launch is closed from November 1st - June 30th. This stretch of the river is a sanctuary for over-wintering waterfowl. The National Monument Road to the Homesteader's Cabin/White Bluffs View Point is a good road that should be driven at slow speeds.

14. HOMESTEADER'S CABIN & BOAT LAUNCH

Thousands of Native Americans still occupied the basin when Lewis and Clark passed just south of the Reach in 1805. Fur trading and military posts gave rise to the initial settlement of the area. The ferry crossing on the White Bluffs road, a probable Indian trail, was the hub of transportation, and the scene of many cattle drives and wild horse roundups for the region. Remnants of the road are visible in parts of the Monument Steam. Boats and wagons met here to transport supplies and gold between the coast and mines in British Columbia, Montana and Idaho.

Around 1870, scattered homesteads appeared along the river banks struggling to farm and raise stock. The only standing structure from this time period is a log cabin built about 1894, at the ferry landing, which served as a blacksmith shop and possible living quarters. Promises of irrigation just after 1900 spurred spirits and growth in the White Bluffs, Hanford, and Wahluke settlements. The Hanford Ditch built in 1907 carried water from pumping

stations along the river to anxious farmers. Several pumping stations remain in the Monument today. The arrival of the spur line of the Northern Pacific Railroad to Hanford in 1913 brought more families. Settlement continued until the Depression in the 1930s.

For thousands of years people have depended on the Hanford Reach of the Columbia River, or "Chiawana" (Big River), to survive in the desert environs of the Columbia Basin. As early as 8,000 years ago, the ancestral inhabitants of today's Wanapum People, Yakama Nation, Confederated Tribes of the Colville, Confederated Tribes of the Umatilla Reservation and the Nez Perce fished, hunted and collected a variety of natural resources in the area. The abundant salmon were complimented by upland roots, seeds and game.

Seasonal gathering of resources like spring roots or fall Chinook salmon required moving 'camps' often. Tule (bulrush) mats were draped over willow poles for temporary shelter. In winter, shallow oval pits were dug and poles covered with tule, willow or hides for more permanent 'house pit' villages along the Reach. Even today, Native Americans gather the tules for making house coverings, sleeping mats and other household uses. Several thousand Native Americans still occupied the basin when Lewis and Clark passed just south of the Reach in 1805.

15. WHITE BLUFFS SCENIC OVERLOOK

The White Bluffs View Point offers a magnificent view of the Hanford Reach below. The diversity of habitats supports a diverse assemblage of wildlife species. The shrub-steppe ecosystem supports an unusually high diversity of native plant and animal species, including significant breeding populations of nearly all steppe and shrub-steppe dependent wildlife. Mature sagebrush/bunch grass and riparian areas are of particular importance for wildlife. The sagebrush is either a food source or provides nesting, resting, thermal and escape cover for a wide variety of species.



Other value for wildlife includes the thick canopy which protects under story vegetation (forbs and grasses) that can be a valuable food source for wildlife. Riparian areas provide structure and diversity critical for nesting, resting thermal, and escape cover, as well as abundant water. Numerous wildlife species depend upon the Monument's intact ecosystems—43 species of fish, including threatened and endangered salmon and trout;

40 mammal species; 246 bird species; 4 amphibian species; 11 reptile species; and over 1500 invertebrate species have been documented on the Monument.

Elk are one of the premiere attractions on the Monument. Extirpated from the area for decades, elk were reintroduced in Yakima County and first seen in the Rattlesnake Hills area in 1972. By 1990, the herd had grown to over 800 head; the current wintering number ranges up to 670 animals.

Fire is one of the largest threats to the sagebrush steppe ecosystem. Fires ignited by humans have torched well over 100,000 acres on the Monument in the past decade alone. These fires are outside of the natural fire regime that would be normal for this area. The sagebrush does not re-sprout after fire, and therefore large areas have been denuded of the critical shrub component of this ecosystem. Cheat-grass, a non-native, introduced species, also fuels fires and can cause them to spread further and burn hotter than they would have historically. A large area (over 20,000 acres) around the White Bluffs view point burned in the summer of 2007. Because of the harsh climate of the Hanford Site, hot summers and cold, dry winters, it can take decades for this ecosystem to recover from such a large disturbance.

SALMON & THE HANFORD REACH

The Hanford Reach is the last free-flowing section of the Columbia River upstream from Bonneville Dam. The Reach contains islands, riffles, gravel bars, oxbow ponds, and backwater sloughs that support some of the most productive spawning areas in the Northwest, including the largest remaining stock of wild fall Chinook salmon in the Columbia Basin. The loss of other spawning grounds on the Columbia and its tributaries has increased the importance of the Reach for fisheries.

The Reach is one of the primary features of the Hanford Reach National Monument, designated by Presidential Proclamation 7319, June 2000, and administered jointly by the Department of Energy and Fish and Wildlife Services (FWS). In July, 2000, the FWS was assigned responsibility for overseeing the interim protection of the "outstandingly remarkable" values that made the Hanford Reach of the Columbia River suitable for addition to the National Wild and Scenic Rivers System, including fall Chinook salmon.

Fall Chinook salmon that spawn and rear throughout the Reach are important to commercial fisheries in the North Pacific Ocean, in-river commercial and tribal fisheries, and ocean and in-river sport fisheries. This stock is also a principal component of the international Pacific Salmon Treaty between the United States and Canada.



Adult spawning in the Hanford Reach has ranged from approximately 20,000 to 90,000 over the last 35 years. Streamflows in the Reach are intentionally limited during fall Chinook spawning season (October-November) with the stated goal of confining spawning activity to lower river elevations that can be maintained through the winter/spring incubation and emergence time period (through mid-June).

Juvenile production is approximately 20-30 million individuals annually. Streamflows vary between lower, late-winter levels and higher spring freshet flows during the spring juvenile fall Chinook rearing period from mid-March through mid-June. The aquatic insects are a critical link in the ecosystem and support the healthy fall Chinook population as well as the native resident fish community.

ABUNDANT WILDLIFE

Othello's wonderful, seasonal weather and 23,200 acres creates pleasant days to enjoy the Columbia National Wildlife Refuge, only five miles from the city. Enjoy fishing, golfing, bird hunting, hiking, biking, sightseeing, unique

geographical development and wildlife viewing. Othello is a wintering area for more than 100,000 ducks (mostly mallards) and Canada geese. Some mallards, redheads, and cinnamon teal nest on the refuge along with various song, water, marsh, and shorebirds, hawks and owls.

16. OTHELLO CITY HALL

(509) 488-5686 www.othellowa.gov

The arable land, ample water supply, and favorable climate contribute to Othello's bright potential. More than sixty crops are produced here, and half the nation's french fries are made from potatoes grown in this area. Slice into a delicious red apple or savor the tasting rooms of local wineries to sample two of Othello's burgeoning industries. Othello's recreation sites include two miniparks, one Neighborhood Park, and a community park, all encompassing 43.4 acres of land. You'll find serenity watching endless vees of geese and Sandhill Cranes sweeping across blue skies, creating a sense of awe in nature's wide open, carved spaces created by Ice Age flooding.



OTHELLO SANDHILL CRANE FESTIVAL

(509) 989-5606 www.othellosandhillcranefestival.org

The 2023 Othello Sandhill Crane Festival is scheduled to be held March 24-26, 2023. Check out their Facebook page for updates, arts & crafts, photo contest, virtual auction, T-shirt sales, and soon to be virtual or in-person Festival with guests speakers.

1. OTHELLO CHAMBER OF COMMERCE

(509) 488-2683 705 East Hemlock St. Othello, WA 99344 www.chamberofothello.org

2. THE OLD HOTEL

(509) 488-5936 33 East Larch St. Othello, WA 99344 www.oldhotelartgallery.com

This Historical Landmark (built in 1911-12) served as a

roundhouse stop over for the railroad crews. The Old Hotel Art Gallery hosts the 1946 Old Milwaukee Interpretive Caboose, restored as an Interpretive Center for the public and school groups. In 1975, the Hotel was placed on the Washington state Registry of Historic Places. The Hotel and Art Gallery displays art and handcrafts produced by Northern artists and the hotel houses a good selection of books on cultural history of the region.

3. OTHELLO CITY HALL

(509) 488-5686 500 East Main St. Othello, WA 99344 www.othellowa.gov

4. COLUMBIA NATIONAL WILDLIFE REFUGE DRIVE

51 South Morgan Lake Road (509) 488-2668 fws.gov/Refuges/Columbia

Please see page 32 for complete information on the Columbia National Wildlife Refuge Drive.

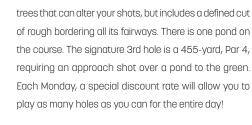
17. FOXY ROXY WINERY

(509) 989-0760 3744 Hwy. 26 Othello, WA 99344 www.foxyroxywines.com

18. ROYAL CITY GOLF COURSE

(509) 346-2052 13702 Dodson Rd. S. Royal City, WA 99357 www.royalcitygolfcourse.com

This highly-rated regulation 9-hole public course offers fast greens and hilly terrain. This course only has a few



19. GARD VINTNERS

(509) 346-2585 13000 Road D. SW Royal City, WA 99357 www.gardvintners.com wine@gardvintners.com

20. ROYAL CITY

Royal City is a prime agricultural area, farming fruit, vegetables, hay and grain. Fishing and bird hunting are also popular. There is a public golf course and RV park. The combination of neighborly, caring citizens, year-round pleasant weather and a great school district makes Royal City a wonderful place to live, work and raise a family. The Potholes Reservoir is the largest earthen filled dam open to the community for water sports, boating, some of the best fishing and a whole lot of family fun!

ROYAL CITY SUMMERFEST

(661) 476-9854 www.rcsummerfest.org

Summerfest is always the second weekend in July at Lion's Park in Royal City. You don't want to miss out on this two-day event full of country fun, including a BBQ, fireworks, live music, a grand parade, FREE Breakfast, the Run Royale 5K & 1 mile, quilt show, dancing horses, mariachi band, pet parade, kid activities with inflatable toys, concessions and vendors.

DTP DRAG RACING

Facebook "DTPRacewars"

Experience the excitement of quarter mile legal drag racing, held several times a year with thousands of spectators. Join their Facebook page "DTPRacewars" for up-to-date racing information. Concessions are available.

SIP OF THE SLOPE

Facebook "Sip of the Slope"

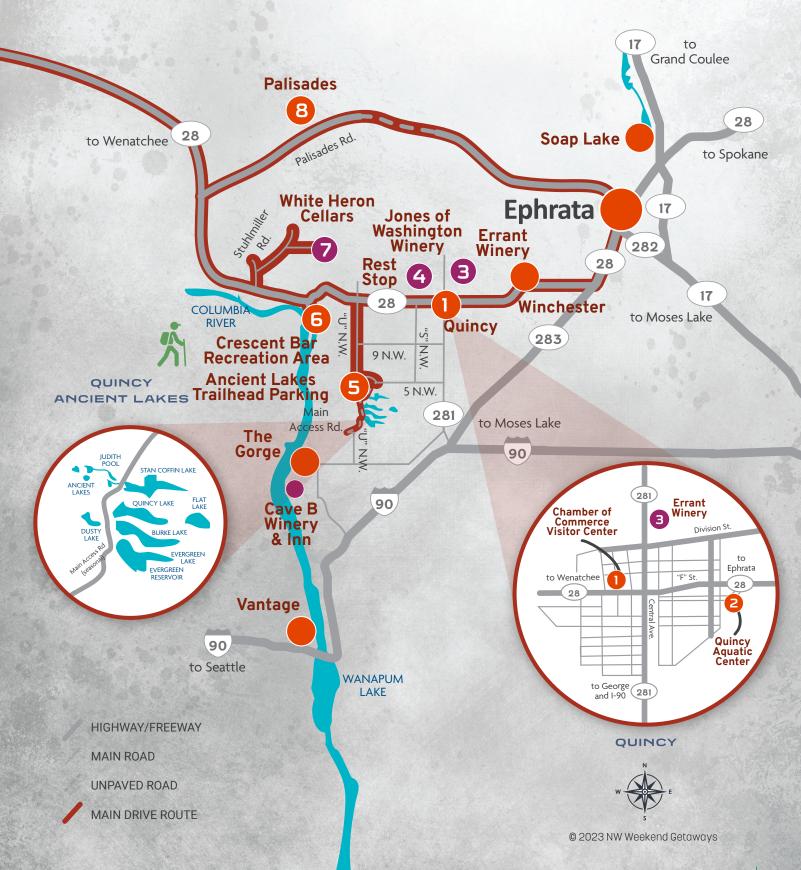
In September, the SHOC "Strengthening the Heart of the Community" group showcases local wines in a nursery garden setting. Enjoy dinner and a silent and live auction. Ten to twelve wineries are represented.

THIS COMPLETES THE HANFORD REACH NATIONAL MONUMENT DRIVE.



QUINCY / ANCIENT LAKES & PALISADES

QUINCY VALLEY, CHOOSE YOUR EXPERIENCE - 114.7 MILES





Quincy Valley, Choose Your Experience - 114.7 miles

Travel through the rich farmlands of the Quincy/Ancient Lakes area and experience the taste of fine wines, great fishing and wildlife viewing. You can also visit a resort on the mighty Columbia River, or travel through a basalt canyon carved by the Ice Age Flood waters thousands of years ago, now home to farms and ranches.

1. QUINCY VALLEY CHAMBER OF COMMERCE VISITORS CENTER

(509) 787-2140 119 F Street SE Quincy, WA 98848 Open Mon - Fri, Spring/Summer 9am-3pm Fall/Winter 10am-2:30pm www.quincyvalley.org

About 70 different crops are grown in the Quincy valley. On the 2nd Saturday of each September, a celebration is held called "The Farmer Consumer Awareness Day." There are free bus tours to local farms, dairies, orchards, processing plants, and packing houses.

2. QUINCY AQUATIC CENTER

(509) 787-4158 724 F Street SE Quincy, WA 98848 Open Mon-Fri 1:00 to 8:30pm, Sat/Sun 1 to 6pm www.quincywashington.us

The 4,000 sq. foot Quincy Aquatic Center provides a fun,

safe opportunity for summer recreation. Its central location with ample parking provides easy access by car, bike or foot. The zero depth entry provides a swim/play area for all ages. Kids can also enjoy the 180 ft. water slide, mushroom/umbrella water toy, and water basketball. Swim lessons teach vital life skills to children and adults and area youth develop their job skills through summer employment. The grass picnic area is a great place for family picnics and reunions.

Quincy Aquatic Center was achieved through many volunteer hours, donations, fundraising and an IAC Grant. Close to other recreational amenities, the pool offers a great place to congregate and socialize.

3. ERRANT CELLARS

(509) 289-9660 15 B St. SE Quincy, WA 98848 errantcellars@gmail.com www.errantcellars.com Open May-Sept, Saturday-Sunday, 1 to 6pm Oct-April, Saturdays 1 to 5pm

Errant Cellars was born out of a passion for wine that led to years of study and first hand experience in the wine industry. The owner believes that wine making is a perfect mixture of art and science, a combination that keeps the winery and wines alive and changing. They follow the

philosophy that "Good grapes produce good wines" is their philosophy. For this reason, they select their fruit from a variety of choice vineyards located in Central Washington.

4. JONES OF WASHINGTON WINERY

(509) 787-8108 1004 F Street SW Quincy, WA 98848 Tasting: Summer Mon-Sat, 12pm-6pm, Sun 12pm-5pm www.jonesofwashington.com

Jones of Washington is a family owned and operated winery that is committed to small-batch artisanal wines crafted with all the love and attention that people who are closely tied to the land can make. Take "S" NW Road to 9NW. Check the schedule for holiday hours.

4. QUINCY / ANCIENT LAKES WILDLIFE AREA

8.0 Miles Round Trip

The Washington Department of Fish and Wildlife (WDFW) gravel road into the wildlife area is accessible only from the "U" NW entrance and is open to vehicles from March 1st (subject to road conditions) through September 30. There are several marked parking areas, camping areas, boat ramps and outhouses that are accessible from the four mile long gravel access road. The road is traditionally closed to

motor vehicles Oct. 1 through Feb. 28 during hunting season. Foot traffic is allowed year-round.

FISHING AND WILDLIFE

The Quincy/Ancient Lakes are excellent for wildlife viewing and offer great fishing opportunities. The lakes are an interesting stop for bird-watchers. Waterfowl, pelicans, and Great Egret spend their summer months at the wildlife area. In the fall and winter, thousands of waterfowl use the lakes and wetlands interspersed with basalt outcroppings and pillars as a stopover on their migration route. Birds: Birds of Prey, Eagles, Shorebirds, Songbirds, Upland Birds, Wading Birds, Waterfowl. Mammals: Deer, Small Mammals. Other: Butterflies, Reptiles/Amphibians, Wildflowers.

From "U" NW turn right at (Public Fishing/Hunting Sign) onto Main Access Road and go to gate. Continue on the Main Access Road down into the canyon to the Ancient Lake Parking on your right.

TRAILHEAD TO THE ANCIENT LAKE AREA

6.0 miles round trip Trail map available at www.wta.org

Spring is the best time to hike Ancient Lakes - it is usually sunny, warm weather and the wildflowers are in bloom. Start your hike on the trail past the gate at the end of the parking lot. Just short of a mile, you will curve off the trail to the left toward Ancient Lakes (going straight will take you to Dusty Lake, another wonderful destination). This trail will take you into the coulee and to the lakes.

Make sure to save time to explore the entire lake basin. This wetland area provides habitat for many species of birds and mammals. And it's entertaining to watch the swallows flit in and out of the basalt cliffs. The lakes are in an area that receives runoff from local agricultural fields, and packing



in your own water is strongly recommended. Do not drink the water, packing in your own water is strongly recommended.

Continue on Main Access Rd., the first lake you come to is Stan Coffin Lake on your left. The next lakes are Quincy and Burke Lakes. After passing Burke Lake the road will curve right and take you across the earthen dike dam and around Evergreen Reservoir. Continue on Main Access Rd. to the east gate to two parking areas, outhouses and boat ramps on the east ends of Burke Lake and Evergreen Reservoir.

END SPUR DRIVE



(509) 754-5002 23618 rd 8.6 NW Quincy WA 98848 www.grantpud.org/recreation

Grant PUD is in the middle of a two-year project to make significant upgrades to the Crescent Bar area. A new marina, boat launch, day-use park, 55-site RV campground, pedestrian trails are planned to be completed by Memorial Day of 2017. The recreation site also includes a 9-hole golf course.

6. WHITE HERON CELLARS

(509) 797-9463 23832 Fine Wine Rd NW Quincy, WA 98848 Open Thurs - Mon, 11am to 6pm www.whiteheronwine.com

The winery, founded in 1986, is nestled in its home Mariposa Vineyard and bottles estate Roussanne, Syrah, Pinot Noir, and a meritage type red wine. Please call ahead from January to March. Tours are given upon request.

7. PALISADES

The first portion of this scenic drive takes you through the Palisades Canyon lined by basalt walls carved out by the great ice age floods. There is a 7.0 mile unpaved stretch and you will be on a gravel road.

At the Billingsley Ranch be sure to look to your left as you pass through the ranch for a view of the Columnar Basalt Rock formation. When you return to the paved road again you will be back in scenic farm county and back into Ephrata.

THIS COMPLETES THE SCENIC QUINCY / ANCIENT LAKES & PALISADES DRIVE.



COLUMBIA NATIONAL WILDLIFE REFUGE



COLUMBIA NATIONAL WILDLIFE REFUGE

Formed by Fire, Ice, Flood & Volcano - 114.7 miles



The Columbia National Wildlife Refuge DAYtour takes you through a "refuge formed by fire, ice, flood, and volcano." The refuge is in the middle of Washington's famous Channeled Scablands, whose characteristic features were formed 12,000 years ago when a massive flood drained glacial Lake Missoula.

Deep canyons were eroded into the basalt forming the Scablands. The northern part of the refuge is a combination of cliffs, canyons, lakes, and the remains of lava flows. This area is called the Drumheller Channels and was designated a National Natural Landmark in 1986. In this amazing landscape, visitors have the opportunity to see many species of wildlife in their native habitat. The drive begins and ends at:

1. EPHRATA CHAMBER OF COMMERCE VISITOR INFORMATION CENTER

(509) 754-4656 112 Basin St. SW, PO Box 275, Ephrata, WA 98823 www.ephratawachamber.com

2. MARSH UNIT #1

Marsh Unit #1 is a waterfowl production area to see great blue herons and wintering Tundra Swans.

3. SODA LAKE VIEW POINT

Soda Lake is fed by water spilling from the Potholes behind O'Sullivan Dam. Fishing is good, and there is a campground, picnic area, and restrooms.

4. SODA LAKE DAM / PILLARS, WIDGEON & HAMPTON LAKES

Park here and enjoy a stroll through the Pillar, Widgeon and Hampton Lakes chain. If you are really ambitious, walk along the Potholes Canal with great views of the area. The trail needs work and is overgrown, but the canal road is excellent for walking.

5. MARSH UNIT #1 VIEW POINT

This viewpoint at the southeast end of Marsh Unit #1 offers a spectacular view of the marsh and provides wildlife observation. There are dike roads but no designated trails.

6. CRAB CREEK TRAILHEAD

Crab Creek Trailhead provides the opportunity to see passerine birds, raptors, quail, and deer. The trail is 1.4 miles and the topography varies slightly, but is level following the Crab Creek floodplain.

7. UPPER GOOSE LAKE

This lake offers hiking, picnicking, wildlife observation, and excellent fishing. There are no restroom facilities here. The road is subject to seasonal driving closure but walk-in is always permitted, and currently camping is allowed; when the gate is open there is also a boat ramp access.

8. FROG LAKE/MARSH UNIT #2 LOOP TRAILHEAD

Frog Lake Trail offers beautiful vistas and varied terrain. Six miles of trail in the area are marked with interpretive signs explaining how plants adapt to their environment and details about wildlife in the area. Many types of birds

and mammals can be seen as well as bunch grass, flowering sage, cattails, and basalt formations. The first 1.2 miles of Frog Lake Trail traverse wetland seeps and sagebrush/grass uplands. Gaining 220 feet in elevation, it takes hikers to a mesa top, where a 0.6-mile loop offers breathtaking views in all directions. The trail doubles back to return to the trailhead. Marsh Unit # 2 trail highlights managed wetlands.

9. PARA HOMESTEAD MARKER

Historical Marker of an early settler.

10. COLUMBIA NATIONAL WILDLIFE REFUGE HEADQUARTERS

(509) 488-2668 51 S. Morgan Lake Rd. Othello, WA 99344 fws.gov/Refuges/Columbia

11. DEADMAN'S BLUFF

As you leave Para Historical Marker, to your right as you approach Deadman's Bluff, about half way down the cliff

point, you can see the outline in the rocks of what looks like the face carved in the rock.

12. COLUMNAR BASALT PILLARS

Some of the best examples of columnar basalt, formed eons ago by volcanic forces and since exposed to view, can be seen near the Crab Creek Marsh Unit #3.

13. CRAB CREEK MARSH UNIT #3

Experience hiking and wildlife viewing. Crab Creek is special because it has the distinction of being the longest creek in the United States, and much of it is protected as wildlife habitat.

14. HUTCHINSON LAKE / SHINER CANOE AREA

Hutchinson Lake offers photo opportunities, wildlife observation and is a great place for canoeing (no gas motors). There is a boat ramp and a canoe dock.



15. DRUMHELLER CHANNELS NATIONAL LANDMARK

This region of the Drumheller Channels has a very rich geological History highlighted by periods of extreme geophysical violence - ice flood and volcanic activity. From high above the scablands, visitors can view the rugged expanse to the east.

16. ROYAL LAKE

The wetland in the bottom of this basalt canyon provides shelter and food for many varieties of birds and small animals. This is an excellent viewing point for water birds, including sandhill cranes during migration in early spring. The easiest way to locate sandhill cranes is by listening for them.

17. MARDON RESORT

(509) 346-2651 8198 Highway 262 SE Othello, WA 99344 www.mardonresort.com

The resort is situated on the southwest shoreline of Potholes Reservoir. This is Big Rig RV Park with a marina, restaurant, store and cottages. There are hiking trails to beautiful Corral and Chukar Lakes from this location. Dock Fishing, mini golf, kayak, paddleboard and motorboat rentals available, too.

18. O'SULLIVAN DAM

O'Sullivan Dam (3.5 miles) is the largest earthen dam in the United States. The reservoir contains 23,000 surface acres of water and is known as Grant County's "Ocean in the Desert." This man-made dam provides irrigation water and flood control for most of South-Central Washington.

19. POTHOLES STATE PARK

(360) 902-8844 Open Summer 6:30am to dusk Winter 8am to dusk

Located west of O'Sullivan Dam, Potholes State Park offers RV and tent camping, picnicking, bathrooms, a dump station, and a boat launch ramp.

The park provides easy access to the 14,000 acre sand dune area, with a golf course and services near by. Potholes State Park is managed by Washington State Parks, and WDFW manages the surrounding wildlife area.

THIS COMPLETES THE COLUMBIA
NATIONAL WILDLIFE REFUGE DRIVE.







Grant County, Washington

Golf, Wineries & Microbreweries



A driving force for golfing in Grant County is the year-round availability of the courses. Some were open 361 days last year. The fun of playing golf upon these acres of landscaped greens below the colorful basalt walls, or in the midst of the desert steppe terrain on a lakeshore is an experience not to be missed.

Grapes grown in sun-drenched Grant County,
Washington, become some of Washington
State's most impressive award-winning premium
wines. Many Grant County Wineries feature
tasting rooms and a calendar of special events,
tastings, and concerts. Look for local Grant
County wineries throughout the county.

GOLFING

VIC MEYERS GOLF COURSE
AT SUN LAKES
BANKS LAKE GOLF & COUNTRY CLUB
OASIS RV PARK GOLF COURSE
MOSES LAKE GOLF CLUB
MOSES POINTE GOLF RESORT
LEGACY GOLF RESORT AT
FRENCHMAN HILLS
COLOCKUM RIDGE GOLF COURSE

CRESCENT BAR RECREATION AREA
GOLF COURSE
SUNSERRA AT CRESCENT BAR
ROYAL GOLF COURSE
LAKEVIEW GOLF COURSE
& COUNTRY CLUB
DESERT AIRE GOLF COURSE
LAVA LINKS DESERT GOLF
SAGE HILLS GOLF CLUB

VINERIES & MICROBREWERIES

BEAUMONT CELLARS
CAMAS COVE CELLARS
CASCADE CELLARS
CAVE B ESTATE WINERY
CHRIS DANIEL
ERRANT CELLARS
FOXY ROXY WINERY

GINKGO FOREST WINERY
JONES OF WASHINGTON
NEPPEL CELLARS
WHITE HERON CELLARS
WINCHESTER ESTATE WINERY
SQUIRREL FIGHT ARTISAN BREWING
TEN PIN BREWING CO.









he Coulee Corridor National Scenic Byway is approximately 150 miles between Omak and Othello in north central Washington and includes many loops and connecting spur routes.

Varied land and water activities will appeal to people interested in learning about history, geology, nature, and agriculture. Car touring, hiking, biking, boating, swimming and fishing are some of the diverse recreational pastimes to enjoy. Consider taking a self-guided tour or getting involved in indoor and outdoor classrooms, parks, and interpretive centers scattered generously around the area.

Regional cultural history is displayed at museums up and down the corridor in nearly every town. Take walking or driving tours of historic districts or enjoy the views on urban and rural trails. Finding downtown murals in many of the towns can lead visitors to colorful illustrations of significant events, activities, people and places. Consider attending a Pow-Wow

in Soap Lake or Nespelem, or town festivals and sporting events. Chambers of Commerce can direct visitors to local sights and events.

View unparalleled scenery and participate in limitless recreational opportunities on or around waterways along the Coulee Corridor. Columbia Plateau and Okanogan Highlands geology and shrub-steppe habitat ecosystems are well illustrated along the length of the Coulee Corridor. Visit intersecting segments of the Ice Age Floods National Geologic Trail which overlaps some of the Coulee Corridor.

Ice Age floods stories are vividly displayed at the Dry Falls Visitor Center south of Coulee City. Learn about the unique mineral qualities of Soap Lake. Check out the massive concrete structures that are part of the Columbia Basin Irrigation Project. Visit Grand Coulee Dam and go south, following the paths of ice age flood waters in and around lakes and drainages throughout the corridor. From Grand Coulee Dam,

check out the canals and waterways which provide tremendous amounts of water to irrigate nearly 700,000 acres of agricultural crops in a multi-county area throughout this desert oasis.

There are five new community kiosks between the towns of Grand Coulee-Electric City, in the park on the shoreline of Banks Lake in Coulee City, along Soap Lake next to the Visitor Center and in the towns of Warden and Othello. These kiosks identify key features of the Coulee Corridor and highlights history and activities in each identified town.





COULEE CORRIDOR CONSORTIUM

PO Box 123, Grand Coulee, WA 99133

www.couleecorridor.com







MARCH 24-26, 2023

Lectures at Nazarene Church 835 S. 10th Ave. Othello, WA

Food Trucks available for lunch.

G Othello Sandhill Crane Festival

Register online at the Sandhill Crane's website

OthelloSandhillCraneFestival.org



| RV PARKS & CAMPGROU C-CABIN CG-CAMPGROUNDS VR-VACATION RENTAL S-SEAS | UNDS | Lodgin | Type Rates Pe | Boat la | X | Laund | | | | | | | | | | | | | | | | | |
|--|--|--|--|----------------------------|----------------|------------------|-----------------------|--------------|------------|---------------------------------------|--------------|-----------|-------------|---------|--------------------------|----------------|------------------------|------------|---------|---------|-----------------------|-----------------|-------|
| Mar Don Resort 8198 Hwy 262 S.E. Othello 99344 | (509) 346-2651 mardonresort.com | 1-2651 | x x | | | | | | | | | | | | | | | | | | | | |
| O'Sullivan Sportsman Resort 6897 Hwy 262 S.E. Othello 99344 | (509) 346-2447 osullivansportsmanresort.com | VR 410 X X X X X X X X X | | | | | | | | | | | | | | | | | | | | | |
| Potholes State Park 6762 Hwy 262 East Othello 99344 | (509) 346-2759 parks.wa.gov | 1651 | | | | | | | | | | | | | | | | | | | | | |
| Sun Desert RV Park 7472 Road F S.E. Othello 99344 | (800) 228-4012 sundesertpark.com | 62-2651 | | | | | | | | | | | | | | | | | | | | | |
| WARDEN RV PARKS & CAMPGROUNDS C-CABIN CG-CAMPGROUNDS VR-VACATION RENTAL S-SEAS Sage Hills Golf & RV Resort 10400 Sage Hills Rd. Warden 98857 | UNDS ONAL (509) 349-2603 sagehillsgolf.com | CG | Rate: Les La | Poot Lai | | Driub Aring C | | | Mater | X X X X X X X X X X X X X X X X X X X | | | | | | | | | | | | | |
| ROYAL CITY RV PARKS & CAMPGROU c-cabin cg-campgrounds vr-vacation rental s-seas | UNDS onal | Lodojin | He Age F. Pe | paces paces post lai | ak Kull Hoo | Drub Kribs | Jajion/Self Stoner | jet Petsh | oned Mater | Pullin | ough (cabin) | jtage Rei | Pare PoolSi | Vestroi | nd Availabi Pichic Ar | jith Goup R | eservation Tent Car | in Boat Re | ntal Ba | o paydo | noo und Grocery | ziore Toilet | Lauré |
| Royal Golf | (509) 346-2052 | | | | | | | | | | | | | | | | | | | | | | |

1. OTHELLO

Course RV Park 13702 Dodson Road S. Royal City 99357

The valuable combined qualities of arable land, ample water supply, and favorable climate contribute to the bright potential for our community. More than 60 crops are produced in the Basin. Half the nation's french fries are made from potatoes grown in the area. Slice into a delicious red apple or savor wine at the tasting rooms of local wineries to sample two of our burgeoning industries. Othello's current inventory of parks and recreation sites include two mini-parks, one neighborhood park, and one community park. These existing parks and recreational facilities encompass a total of 43.4 acres of land.

2. OTHELLO SANDHILL CRANE FESTIVAL

MARCH 24-26, 2023 www.othellosandhillcranefestival.org

The 2023 Othello Sandhill Crane Festival is scheduled to be held March 24-26, 2023. Check out their Facebook page for updates, arts & crafts, photo contest, virtual



auction, T-shirt sales, and soon to be virtual or in-person Festival with guests speakers.

CITY POINTS OF INTEREST

1. CITY OF OTHELLO / CITY HALL

(509) 488-5686 500 E. Main St Othello, WA 99344 www.othellowa.gov

2. OLD HOTEL ART GALLERY

(509) 488-5936 33 East Larch St Othello, WA 99344 Open Tues - Sat, 10am to 5pm

The Old Hotel was built in 1911-12 to serve the railroad crews at this roundhouse stop over. In 1975, the Hotel was placed on the Washington state Registry of Historic Places, and houses many books on the cultural history of the region. The Hotel and Art Gallery displays the art and handcrafts of local artists.



3. OTHELLO CHAMBER OF COMMERCE VISITOR CENTER

(509) 488-2683 33 E. Larch St Othello, WA 99344 www.chamberofothello.org manager@chamberofothello.org

The Chamber of Commerce Visitor Center is located inside the Old Hotel

COLUMBIA NATIONAL WILDLIFE REFUGE

The refuge is in the middle of Washington's famous Channeled Scablands, formed 12,000 years ago when a massive flood drained glacial Lake Missoula. Deep canyons were eroded into the basalt forming the Scablands. The northern part of the refuge is a combination of cliffs, canyons, lakes, and the remains of lava flows. This area is called the Drumheller Channels and was designated a National Natural Landmark in 1986.

3. WARDEN

(509) 349-2033 201 South Ash, P.O. Box 428 Warden, WA 98852 www.cityofwarden.org

Warden is a small town with a big heart. As with many Columbia Basin Communities, agriculture is the driving force behind its existence. Birders will enjoy viewing the thousands of game birds that visit the Warden area during the spring and fall migrations. Many species of ducks as well as thousands of Canada Geese stop off at Warden farms to feed and rest. The Chinese ring-neck pheasant has taken a liking to the lush farms as well. Warden Community Days, held on Labor Day Weekend is a fun experience for the whole family.

4. POTHOLES STATE PARK

www.parks.wa.gov

Potholes State Park, also known as the "ocean in the desert," is located on O'Sullivan Dam. This State Park offers RV and tent camping, picnicking, bathrooms, a dump station, and a boat launch ramp. The Park provides easy access to the sand dune area, 14,000 acres in all, open for your pleasure. There is a golf course and services nearby. The park is managed by the Washington State Parks Commissions.



Centrally located in Washington State

GCFairgrounds.com

(509) 765-3581 3953 Airway Dr. NE Moses Lake, WA 98837

- More than 300 days of sunshine a year
- Over 400 horse stalls / Livestock barns
- 56 full & over 400 partial hook-ups
- 5000 seat rodeo arena
- Tree-lined campgrounds
- Two spacious horse pavilions
- Comfortable indoor venues
- · Convenient parking for all groups
- Easy I-90 Access



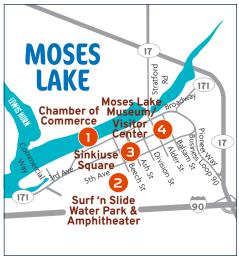
5. MOSES LAKE

Moses Lake hosts one of the state's largest natural fresh water lakes, plus numerous parks and campgrounds. Visit the Surf 'N Slide Water Park, Farmer's Market on Saturdays (seasonal) and the Centennial Theatre, an outdoor amphitheater located on the lake front. There are free concerts there most Saturdays in the summer.

CITY POINTS OF INTEREST

1. CITY OF MOSES LAKE VISITOR INFORMATION CENTER

(509) 764-3820 401 S. Balsam St. Moses Lake, WA 98837 www.tourmoseslake.com



2. MOSES LAKE SURF 'N SLIDE WATER PARK

(509) 764-3842 Corner of Dogwood & 4th Moses Lake, WA 98837 www.mlrec.com Open Memorial Day through Labor Day

The Surf 'N Slide Water Park features the Flowrider, an artificial surfing simulator, and a 300 foot lazy river. Also featured are: a zero depth beach and bay area; Two 200-foot water slides, treasure island water feature, baby octopus slide, one and three-meter diving boards, tube slide, handicapped accessibility, large deck and patio area, two sand volleyball courts, picnic shelter, children's wet sand playground area, full service concession stand, and affordable admission.

3. SINKIUSE SQUARE

306 Ash St. Moses Lake, WA 98837

Community gathering place in the heart of Moses Lake's downtown district with a small amphitheater, an EV charging station and fountains.

4. MOSES LAKE MUSEUM & ART CENTER

(509) 764-3825 401 S. Balsam St. Moses Lake, WA 98837 FREE Admission Open Mon - Sat 11am - 5pm Closed major holidays

6. CAMAS COVE CELLARS

(509) 765-9532 911 Camas Place S. Moses Lake, WA 98837 www.camascovecellars.com



CASCADE MARINA



NUMBER ONE IN CAMPING FUN!

NEW FOR 2022

BIG RIG CAMPING - Up to 50' Coming Soon!

Pontoon Boat & Rentals

Oversize Boat & RV Storage - 14 x 40

For Reservations Call (509) 766-6745

BOAT REPAIRS BY APPOINTMENT (509) 765-6718

Accessories • Props • Parts • Gas • Oil

Their small boutique vineyard is located on a former sand dune which is now stabilized by the grape vines. The vineyard's southern exposure allows us a few more days of frost free weather. The sandy volcanic ash soil produces rich flavors in the grapes adding depth and complexity to the various wines.

7. NEPPEL CELLARS

(509) 765-4404 1751 Rd E. NE Moses Lake, WA 98837 www.neppelcellars.com

Neppel Cellars wines exemplify the full bodied fruits for which our area of Washington State is known. As an estate winery, this exclusivity allows them the attention to detail that brings you their Premier Estate Wines that have been nurtured from "vineyard to bottle."

8. TEN PIN BREWING COMPANY

(509) 766-2739 1165 N. Stratford Rd. Moses Lake, WA 98837 www.tenpinbrewing.com

Ten Pin Brewing is a state-of-the-art brewery that uses only the finest ingredients to brew innovative, flavorful, award-winning beers.

9. PAPA'S SPORTS LOUNGE & CASINO

(509) 750-8357 1165 N. Stratford Rd. Moses Lake, WA 98837 www.papas-casino.com

Sports lounge, casino, restaurant, bowling & hotel.

10. GRANT COUNTY INTERNATIONAL AIRPORT

The Grant County International Airport has one of the longest runways west of the Mississippi and serves as the testing and training facility for Boeing Aircraft. More than 350 foreign and domestic airlines have used the airport for flight crew training. Japan Airlines used the airport for training for nearly 40 years until March 2009.

11. ROCKY FORD CREEK

(509) 754-4624 www.wdfw.wa.gov


These Wetlands were created during the last Glacial Period and probably formed the extreme upper end of Moses Lake. The 7.5-mile creek now contains natural siltation deposits of nutrient-rich soils. Rocky Ford Creek has always been a magnet for aquatic and terrestrial wildlife. The one mile trail along Rocky Ford Creek provides waterfowl viewing. The Wetlands offer excellent fly fishing year round (catch and release and bank fishing only; no wading in the creek). Check on the current fishing regulations.

12. ROCKY FORD CREEK HISTORICAL MARKER

13. BASALT PILLARS

Flood-sculpted basalt pillars left behind by the Great Missoula Floods

Surf'n Slide Water Park Moses Lake, Wa



WATER, SUN AND ROOM TO PLAY

CITY OF MOSES LAKE VISITOR INFORMATION CENTER

(509) 764-3820 • 401 S. Balsam St. Moses Lake, WA 98837 www.tourmoseslake.com • visitorinfo@tourmoseslake.com • Hours: Mon-Fri. 10-5, Sat. 10-4 Please check the Tour Moses Lake website to confirm we are open

Moses Lake is the largest fresh water lake in Grant County with over 120 miles of shoreline, and covers 6,500 acres with an average depth of 18.5 feet. Warm summers (300+days of sunshine) and mild winters characterize the climate around this area. Moses Lake is conveniently located off I-90 and Highway 17.

With more sunny days than any other part of the state and an abundance of water and fresh air, the Moses Lake area has become a haven for sportsmen and sightseers. Explore one of the lakes, potholes, sand dunes or the many other attractions in the area.

You can experience the excitement of waterskiing, skimming your off road vehicle over the sand dunes, or try your angling skills on Moses Lake, which is open year round, and offers walleye, trout, bass, perch, crappie and glue gill. Hunting and fishing are popular pastimes for our area. In the winter months, depending on the weather, enjoy ice fishing on the lake and cross-country skiing in the sand dunes.

Bird watching enthusiasts can find many species in the Columbia National Wildlife Refuge, located just south of Moses Lake. Hunting for goose, duck, and pheasant, or hiking, exploring, camping and communing with nature can keep you busy for days.

The City of Moses Lake Museum & Art Center features works of regional artists and permanent exhibits on the natural and human history of the area. Moses Lake is your "Great Escape" with golf courses, tennis courts, a wonderful Surf 'n Slide Water Park (for all ages), and more than 200 acres of well-equipped city parks. Midsummer also brings our famous Farmer's Market.

EVENTS

www.moseslakespringfestival.com

Moses Lake's community festival with parade, 3-on-3 basketball tournament, carnival, food, vendors and much more on Memorial Day weekend.



ANNUAL EVENTS

| Youth Winter Hockey Classic | Feb. 3-5 |
|--|--------------|
| Adult Hockey Tournament | Feb. 17-18 |
| Farmer's Market May-Oct. | (Saturdays) |
| Spring Break Out Futurity & Barrel Races | March 11-12 |
| Business Expo | March 21 |
| Sand Cup Futurity & Barrel Races Ma | r. 30-Apr. 2 |
| Barrel Daze Barrel Race | April 6-9 |
| WA State Championship BMX Qualifier | May 26 |
| Northwest Gold Cup BMX Qualifier | May 27 |
| Spring Festival Memorial Day | y Weekend |
| Moses Lake Air Show | June 17-18 |
| WA Jr. Golf Assoc. State Championship | Aug. 8-10 |
| Grant County Fair | Aug.15-19 |
| Moses Lake Round-Up Demo Derby | Aug. 15-16 |
| Moses Lake Round-Up Rodeo | Aug. 17-19 |
| Producers Gone Wild Barrel Races | Sept. 1-3 |
| Sand Scorpions Bounty Hole & Freestyle Mud Truck | s Sept. 16 |
| 90's Flannelfest | Oct. 6-7 |
| Team Challenge YBC Finals | Oct. 14-15 |
| Mora Vida Festival | Oct. 28 |
| | |

To confirm details closer to the event, visit the event organization's website or tourmoseslake.com



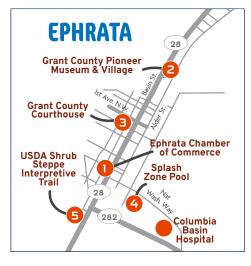
MOSES LAKE

ACCOMMODATIONS

| MOSES LAKE ACCOMMODATIONS | | | 4 Urit | of Segl | | 45 | inge | , _× | | . x0\$ | :15 | | Swift | ` | | | | cer ⁱ | nces , | | | | |
|--|---|----------|------------|---------|----------|------------------|----------|----------------|---------|---------------------|------------|--------|---------|------------------------|-----------|-----------|-------|------------------|------------------|--------------|---------|---------|--------------------|
| M-MOTEL H-HOTEL B-BED & BF | REAKFAST | odging | Ne Huit | of Pear | Pacing P | ooms Restaura | tree Bre | free Wifi | Microwi | verkidde Victere | Swirnfring | 1 % Be | Shuttle | Televisio ^s | kid frier | Pet-frien | EDAMA | Sage Series | enter Smoke t | ee ADA-fried | tree Pa | ROOM SE | Laundry Laundry |
| Best Western Lake Front Inn 3000 W. Marina Dr. Moses Lake 98837 | (509) 765-9211 (800) 235-4255 bestwesternwashington.com | H 157 | 190 109 | | X | Х | х | х | Х | | X | X | , | х | Х | | X | х | x | Х | Х | | |
| Comfort Suites 1700 E. Kittleson Rd. Moses Lake 98837 | (509) 765-3731 comfortsuitesmoseslake.com | H 60 | 260 110 | | Х | | Х | Х | Х | Х | х | | | Х | Х | Х | | Х | Х | Х | Х | | |
| Fairfield Inn & Suites 2380 S. Maiers Rd. Moses Lake 98837 | (509) 765-0500 fairfield.marriott.com | H 84 | 299 109 | | Х | | Х | Х | Х | | Х | | | Х | Х | | | | Х | Х | Х | | |
| Holiday Inn Express & Suites 2300 S. Maiers Moses Lake 98837 | (509) 766-8000 ihg.com | H 96 | | | X | | Х | Х | X | | Х | | | Х | Х | | | Х | Х | X | Х | | |
| Inn at Moses Lake 1741 Kittleson Rd. Moses Lake 98837 | (509) 766-7000 innatmoseslake.com | M 90 | 249 90 | | | | Х | Х | Х | Х | | | | Х | Х | Х | | | Х | Х | X | | |
| Interstate Inn 2801 W. Broadway Moses Lake 98837 | (509) 765-1777 interstateinn-ml.com | M 30 | 90 70 | | | | | Х | Х | | | | | Х | Х | | | | Х | | Х | | |
| Lakeshore Inn Waterfront 3206 W. Lakeshore Ct. Moses Lake 98837 | (509) 765-9201 lakeshoreml.com | M 40 | 180 70 | | | | Х | Х | X | | Х | | | Х | Х | Х | | | Х | Х | Х | | |
| Lakeside Motel 802 W. Broadway Moses Lake 98837 | (509) 765-8651 | M 21 | 75 55 | | | | | Х | Х | Х | | Х | | Х | Х | | | | Х | | Х | | |
| Motel 6 Moses Lake 2822 W. Driggs Dr. Moses Lake 98837 | (509) 766-0260 (800) 466-8356 motel6.com | M 89 | 90 50 | | | | | Х | Х | | х | | | Х | Х | Х | | | Х | Х | Х | | |
| Motel Imperial 905 W. Broadway Moses Lake 98837 | (509) 765-8626 | M 40 | 80 59 | | | | | Х | Х | | х | Х | | Х | Х | Х | | | Х | Х | Х | | |
| Motel Oasis Inn 466 Melva Lane Moses Lake 98837 | (509) 765-8636 moteloasisinn.com | M 35 | 94 65 | | | | Х | Х | Х | Х | х | | | Х | Х | Х | | | | | Х | | |
| Quality Inn 449 Melva Lane Moses Lake 98837 | (509) 765-8886 qualityinn.com | M 63 | 180 72 | | Х | | Х | Х | Х | | х | | | Х | Х | Х | | | Х | Х | Х | | |
| Ramada by Wyndham 1745 Kittleson Rd. Moses Lake 98837 | (509) 766-1000 ramada.com | H 75 | 220 109 | | Х | | Х | Х | Х | Х | х | | | Х | Х | Х | | Х | Х | Х | Х | | |
| Sage & Sand Motel 1011 S. Pioneer Way Moses Lake 98837 | (509) 765-1755 (206) 509-7783 sagensandmotel.com | M 37 | 120 60 | | Х | | | Х | Х | Х | х | | | Х | Х | Х | | | Х | | Х | | |
| Surestay Best Western 1819 E. Kittleson Rd. Moses Lake 98837 | (509) 350-8310 (800) 222-2244 bestwestern.com | H 98 | 198 89 | | | | Х | Х | Х | Х | Х | | Х | Х | Х | Х | | Х | Х | Х | Х | | |
| The Inn on 3rd Ave 309 E. 3rd Ave. Moses Lake 98837 | (509) 765-1170 the-inn-on-3rd- ave.business.site | M 22 | 109 65 | | | | Х | Х | Х | Х | | | | Х | Х | Х | | | Х | Х | Х | | |
| Ten Pin Inn & Suites 1157 N. Stratford Rd. Moses Lake 98837 | (509) 764-7500 tenpininn.com | H 59 | 165 115 | | Х | Х | X | X | Х | | Х | | X | X | X | X | | Х | Х | Х | Х | | |
| Wingate by Wyndham 1734 Kittleson Rd. Moses Lake 98837 | (509) 766-2000 wingatehotels.com | H 80 | 300 120 | | X | | X | X | Х | | Х | | | X | X | | Х | Х | X | Х | Х | | |

MOSES LAKE

| RV PARKS & CAMPGRO C-CABIN CG-CAMPGROUNDS VR-VACATION RENTAL S-SEA: | OUNDS | Lodgin | Agtes: Pe | R Poat C | ear Full Ho | Dump Ok-ups | station/set | et Petshi | oned Water V | ,en Pulith | ouds cabins | ottage Red | pane PoolSi | Veat.ro | Pichic Pichic | Group Hea | keservalic Tentos | ns Boat P | ental Çish Bai | Playdic Playdic | und Grocer | Store Toilet | Laundry |
|---|--|---------------------|-----------|----------|----------------|----------------|-------------|--------------|--------------|------------|-------------|------------|-------------|---------|---------------|--------------|----------------------|-----------|-------------------|-----------------|---------------|-----------------|---------|
| Cascade Marina and Campground 8138 Scott Rd. N.E. Moses Lake 98837 | (509) 760-1845 mlrec.com | CG 15 | 60 45 | | Х | | Х | Х | Х | | | Х | | | Х | Х | Х | Х | | | | Х | |
| Cascade Park Campground 2001 W. Valley Rd. Moses Lake 98837 | (509) 764-3805 mlrec.com | CG 85 S | 42 35 | | Х | Х | | Х | Х | | | | Х | | Х | Х | х | Х | | Х | | Х | |
| Desert Oasis RV Park 600 Yakima Ave. Moses Lake 98837 | (509) 764-5319 desertoasisrvmoseslake.com monthly rate | CG 35 RV | 475 | | Х | | Х | Х | | | | | | Х | Х | | | | | | | Х | Х |
| Grant County Fairgrounds RV Park 3953 Airway Dr. N.E. Moses Lake 98837 | (509) 765-3581 gcfairgrounds.com | CG 500 RV | 40 35 | | X | Х | х | X | | | | | | | Х | Х | Х | | | | | Х | |
| Lakefront RV Park 2300 W. Marina Dr. Moses Lake 98837 | (509) 765-8294 allstays.com/campgrounds | CG 47 RV | 35 35 | Х | Х | Х | Х | Х | Х | | | | | Х | Х | | | | | | | Х | Х |
| Sandy Point Mobile Home RV Park 5943 Road J S.E. Moses Lake 98837 | (509) 765-4863 getrv.com | CG 10 VR 2 | | | Х | | Х | X | X | | | Х | | | Х | | | | | | | Х | Х |
| Sunrise Resorts Pier 4 Campground 3400 Sage Rd. Moses Lake 98837 | (509) 765-4863 sunriseresorts.com | CG 200 RV | | | X | Х | X | X | X | Х | X | X | X | X | X | | Х | Х | | Х | Х | X | х |
| Suncrest RV Park 303 Hansen Rd. Moses Lake 98837 | (509) 765-0355 suncrestrv.com | RV 87 | 60 45 | | Х | Х | Х | Х | | Х | | Х | Х | Х | Х | Х | | | | Х | | Х | Х |
| Willow's Trailer Village 1347 Rd. M S.E. Moses Lake 98837 | (509) 765-7531 monthly rate | RV 31 M 10 | | | Х | Х | Х | Х | | Х | | | | Х | X | х | х | | | Х | | х | Х |



14. EPHRATA

Ephrata is a natural starting point for your journey through Northern Grant County. A thriving commercial district offers a variety of shops and restaurants. Downtown Ephrata features a beautiful outdoor meeting place, Sun Basin Plaza. This park rests on the site of a disastrous fire, which destroyed a restaurant and newspaper office in the late 1980s. Sun Basin Plaza features water fountains, comfortable park benches, and a beautiful mural depicting animals and native vegetation.

CITY POINTS OF INTEREST

1. EPHRATA CHAMBER OF COMMERCE

(509) 754-4656 112 Basin St. SW Ephrata, WA 98823 www.ephratawachamber.com

2. GRANT COUNTY HISTORIC MUSEUM & VILLAGE

(509) 754-3334 742 Basin Street NW Ephrata, WA 98823

This nearly four acre complex offers you a walk through the past and into the bygone era of pioneer life with its authentic historic settings.

3. GRANT COUNTY COURTHOUSE

So.

(509) 754-2011 35 C St. NW Ephrata, WA 98823 www.co.grant.wa.us

This 1917 structure evidences the classical revivalist style and is also on the National Historic Register.

4. SPLASH ZONE COMMUNITY POOL

(509) 754-3456 780 A Street SE Ephrata, WA 98823 www.ephrata.org

Ephrata's Community Aquatic Center!



5. USDA SHRUB STEPPE INTERPRETIVE TRAIL

2145 Basin Street (Hwy 28) Ephrata, WA 98823

This self-guided interpretive trail introduces visitors to the major plants in the shrub steppe environment along the Coulee Corridor.

BIKING IN GRANT COUNTY

ephratabikes@gmail.com

Cyclists of all skill levels will find places to ride in Grant County. The country roads get little traffic, which makes them ideal for customizing a route of your own. A great ride to showcase the local scenery begins and ends in Ephrata. Ride west on Sagebrush Flats Road, take a right on Johnson Road, right on Sheep Canyon Road, then turn right on Road B to head back into town. (17.5 miles.) For a 25-mile loop, go as far as Road 23 NW before taking a right. Get going early to beat the heat, and be sure to bring plenty of water.

DRIVER OPTION

15. SUMMER FALLS

The water is a spectacular sight in the otherwise dry and treeless area. Summer Falls is created by water coming from Banks Lake and plunging 165 feet over a basalt cliff into the upper end of Billy Clapp Lake. The small state park has picnic tables, grass and trees for a quite pause in your travels. NOTE: the falls are only present during the irrigation season March to October.

16. WILSON CREEK

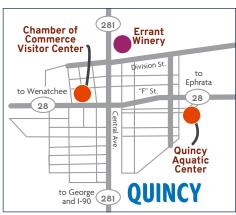
Wilson Creek serves the agricultural needs of family farms and local business in the surrounding community. The railroads brought homesteaders who found the desert fertile for crops. Ranchers and open range horse owners foresaw the demise of the wide open ranges and devised a plan to capture the wild horses. In 1906, several hundred riders assembled at Ephrata to round up thousands of wild horses in what became known as "Last Grand Roundup." By that spring, approximately 5,000 horses were shipped via railroad from Ephrata to buyers in the east.



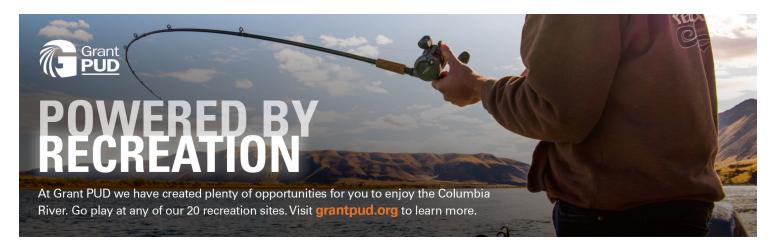
QUINCY

The Quincy Valley is regarded as the "Western Gate to Grant County". The community of Quincy is located near the center of Washington State just 12 miles north of Ephrata on Highway 28. This beautiful valley is framed by ridges which were formed by the ice age floods, one of the largest floods in history. These floods left dramatic sheer cliffs, deep canyons, ancient lakes and filled the valley with deep, fertile soil enriched by volcanic deposits. Today's farmers grow an amazing variety of crops including apples, peaches, cherries, sweet corn, wheat, onions, potatoes and wine grapes. Local area restaurants and wineries take advantage of this bountiful valley.

Come to the Quincy Valley. Rest in luxurious resorts or



quiet hotels. Taste the bounty of the earth in quaint restaurants, fruit stands and award winning wineries.



EPHRATA

| ACCOMMODATIONS M-MOTEL H-HOTEL B-BED 6 | BREAKFAST | Lodgin | O Type # 1 | see Ado | Meeting Meeting | Restaur | Free Bre | seaklast Greenif | widow. | avelfridge Kitchen | Swinning Swinning | 134° 88° | ach & Swift Shuttle | Televisia | kid fries | ,dh Pethief | Spalmas | Sale Ser | center Smoker | ee NA tie | the by | Rooms | ervice Jaundry |
|--|--|---------|------------|---------|--------------------|---------|----------|---------------------|--------|-----------------------|----------------------|----------|------------------------|-----------|-----------|----------------|---------|----------|------------------|--------------|--------|-------|-------------------|
| Best Western Rama Inn 1818 Basin St. S.W. Ephrata 98823 | (855) 516-1090 bestwestern.com/ramainn reservations only | H 70 | 200 89 | | Х | Х | Х | Х | Х | Х | Х | | | X | X | Х | | | X | X | X | | |
| Ivy Chapel Inn 164 D St. S.W. Ephrata 98823 | (509) 754-0629 theivychapelinn.com Special Events ONLY | В | | | Х | | | Х | | | | | | | | | | | Х | | Х | | |
| Sunland Inn 1257 Basin S.W. Ephrata 98823 | (509) 754-5226 sunlandinn.com | M 16 | 275 65 | | | | | Х | х | | | | | Х | Х | Х | | | | Х | Х | | |

| EPHRATA | | | ٠ | Spaces | at | | | e ^t | | | tals | | ć | Pill | | 5 | ~ | ,09 | | |
|--|--|--------------------------|-----------------|-------------|----------|---------------------------------------|---|----------------|---|---|------|---|---|------|---|---|---|-----|---|---|
| RV PARKS & CAMPGRO C-CABIN CG-CAMPGROUNDS VR-VACATION RENTAL S-SEAS | | Loddin | aType ** Rates: | Soar Poar S | Full Hos | X X X X X X X X X X X X X X X X X X X | | | | | | | | | | | | | | |
| Ephrata RV Park & Campground 5707 Hwy 28 West Ephrata, WA 98823 | (509) 787-1062 ephratarvpark.com | CG 93 C 10 S | 65 25 | | Х | Х | Х | Х | Х | | х | Х | Х | | Х | | X | | Х | х |
| Oasis RV Park & Golf 2541 Basin S.W. Ephrata 98823 | (509) 754-5102 oasisrvandgolfresort.com | CG | 35 25 | | Х | х | Х | Х | | Х | х | Х | Х | Х | Х | | Х | Х | Х | Х |
| Sun Basin RV Resort 5522 N. Frontage Rd. W. Ephrata 98823 | (509) 787-0105 | CG RV 30 | 30 25 | | Х | Х | х | Х | Х | | | Х | | Х | х | | | | Х | х |

Explore the remains of the ice age floods. Hike through sagebrush steppe wildlife preserves. Take in the breathtaking view offered by the Gorge Amphitheatre, an award winning outdoor music venue, or step back in time with a visit to the historic Reiman-Simmons House and Pioneer Church.

Recreational opportunities abound in the Quincy Valley including hiking, biking and rock climbing. Enjoy swimming, boating and other water sports with a visit to Sunland Estates or the Crescent Bar recreation area. Fishing and hunting play a major part of recreation in the valley with abundant wildlife resources. Golfers will find several courses to choose from ranging from a par-3 executive course to a full 18-hole course.

Visitors can discover how produce makes it from Quincy's valley to their grocery stores by attending the Farmer-Consumer Awareness Day held the 2nd Saturday in September each year. This proves that Quincy Valley is

truly the land of "Opportunities Unlimited".

CRESCENT BAR RECREATION AREA

(509) 754-5002 grantpud.org/recreation

Grant County has made significant upgrades to the Crescent Bar Area. A new marina, boat launch, day-use park, 55-site RV camp-ground and pedestrian trails. The recreation site also includes a 9-hole golf course.



| ACCOMMODATIONS M-MOTEL H-HOTEL B-BED & | BREAKFAST | Loddy. | OTPE P | See Ad | Neeting. | Restaur | artillound! Free Bre | s caldast Free Wife | , wicrow | Reference Builting Social Secretary States of the Committee States of the Comm | Service Laundry | | | | | | | | | | | |
|--|--|---------|------------|--------|----------|---------|-------------------------|------------------------|----------|--|--------------------|--|---|---|---|---|---|---|---|---|--|--|
| Cave B Inn & Estate Winery at Sagecliffe 344 Silica Rd. N.W. Quincy 98848 | (509) 787-8000 sageclifferesortandspa.com | H 68 | 700 100 | | X | X | | X | | х | X | | X | Х | | Х | X | Х | X | X | | |
| Quincy Inn & Suites 500 F St. S.W. Quincy 98848 | (509) 787-1919 quincyinnsuites.com | M 29 | | | | | | Х | х | Х | | | Х | Х | | | | Х | Х | Х | | |
| The Knight's Inn 912 F St. S.W. Quincy 98848 | (509) 797-7001 | H 42 | | | Х | | Х | Х | х | Х | | | Х | Х | | | Х | Х | Х | Х | | |
| Sundowner Motel 414 F St. S.E. Quincy 98848 | (509) 787-3587 quincy414@gmail.com | M 32 | 89 59 | | | | | Х | х | Х | | | Х | Х | Х | | | | | Х | | |

QUINCY

| QUINCY | | | ₃ .58 | ges o | alt. | | | "et | | | | á | ntals | | . 8 | PHIC PARIS | . 6 | a ^s | | Ċ | _{nor} | | |
|---|---|----------------|------------------|----------|----------|----------------|----------|--------|-------------|---------------|--------------------|-----------|-----------------|---------|------------------------|------------|------------------------------|----------------|------------------|--------|------------------|-------------------|--------|
| RV PARKS & CAMPGROU C-CABIN CG-CAMPGROUNDS VR-VACATION RENTAL S-SEASO | JNDS | ladina | Ne Pales Pea | pogris | Full Hos | Only Prints | Stations | ge p | Nater Water | len Vality | cabin ^C | dtage Pro | Poolisi Pane | Year to | and Available Pictic P | GOUP O | leservation (September 1987) | Boat P | ental Celi Ba | Playdi | Grocer Grocer | y Store Toilet | \aundr |
| Colockum Ridge Golf 17056 Rd. 5 N.W. Quincy 98848 | (509) 787-6206 colockumridgegolf.com | CG 18 | 30 20 | | Х | Х | | Х | | | | | | Х | | Х | | | | | Х | х | |
| Crescent Bar Recreation Area 8894 Crescent Bar Rd. N.W. Quincy 98848 | (509) 754-5002 crescentbarrecreation.com/ camping | RV CG 55 | 65 25 | x x | Х | Х | X X | X X | X X | Х | | | X X | | X X | | Х | | | x x | | x x | |
| Gorge Amphitheatre Campgrounds & RV 754 Silica Rd. N.W. Quincy 98848 | gorgecamping.com gorgeinfo@livenation.com | C 32 | 450 47 | | Х | Х | Х | | | Х | | X | | | | X | Х | | | | Х | х | х |
| Sage Creek Campground 4679 U Road S.W. Quincy 98848 | (509) 770-3634 | CG 50 | | | Х | | | Х | | | | X | | | | | Х | | | | | | |
| Shady Tree RV Park 1099 State Hwy 283 Quincy 98848 | (917) 600-9830 | RV 50 CG | | | Х | Х | Х | Х | | | | | | | Х | | | | | | | х | х |
| The Park at Cave B 348 Silica Rd. N.W. #9468 Quincy 98848 | (509) 630-5905 theparkatcaveb.com | CG 350 | | | | | Х | Х | | | | | | | | Х | х | | | | | Х | |
| Wild Horse Campground | (509) 398-0543 wildhorsecampground.com | CG 350 | 80 | | Х | Х | х | х | | | | Х | | | х | | Х | | | Х | | Х | |

17. CITY OF SOAP LAKE

22456 Baseline Rd. W. Quincy, WA 98848

> (509) 246-1211 P.O. Box 1270 Soap Lake, WA 98851 www.soaplakecity.org

Soap Lake is often called Washington's health resort. The mineral-rich waters of the lake, the therapeutic mud and desert climate make it a popular place for visitors from Eastern Europe, who compare Soap Lake to the highly acclaimed Baden Springs in Germany and other health resorts along the Black Sea. According to folklore, Native Americans regularly met on the shores of Soap Lake for hundreds of years and used the lake water and mud for healing. The Masquers Theatre, one of the longest running performing arts groups in Eastern Washington, is located on Main Street.



| CRESCENT BAR | | | .×c | , | | | | | | | | | | | | | | 6 | | | | |
|--|---|-----------|---------------------|--|-------------|-------------------|---------------------|---------------|-----------------------|-----------------------|------------|---------------|------------------|---------------|-----------------|----------------|---------------------|------------------|--------------|------------------|-------------------|------------------|
| ACCOMMODATIONS | | | Hates Peak | off Segy | ge ooms | urantil out | noe wast | | avelfidde Kitchen | te Units | 134e Be | K & Shift | į, | _ | n4 | hi. | sade seri | nces onter | e. | lus. | e _{ni} , | rice |
| M-MOTEL H-HOTEL B-BED & | BREAKFAST | Lodging | Rates. S | St Pear Pa | ge Rooms | Free P | heaklast. Hee Wi | ,Fi MICTON | avelkidde Kitchen | ette Units Swinnin | 'ske be | Shuttle | <i>Televisio</i> | rud-fries | lah Pethier | Sballya | sade ser citness | enter Smoke | nee ADA. His | tice So | ROOM S | ELA, Tanuda |
| Crescent Bar Vacation Rentals 9217 Redcliff Dr. N.W. Quincy 98848 | (509) 787-2665 crescentbarexcursions.com crescentbarvacationrentals.com | M 27 | 525 225 | |) | | Х | Х | Х | Х | X | X | Х | Х | | | X | | | Х | | |
| Select Rentals at Crescent Bar Condos 8903 Crescent Bar Rd. N.W. #2 Quincy 98848 | (509) 787-1304 (509) 787-1496 info@selectrentals.com | VR 49 | 400 250 | IBC |) | (| х | Х | Х | Х | Х | | Х | Х | | | Х | | Х | Х | | |
| Suites at Crescent Bay 23758 Crescent Bay Dr. N.W. Quincy 98848 | (877) 787-5888 suitesatcrescentbayresort.com long term/monthly condos | VR 13 | 1800 1600 | |) | (| Х | Х | Х | Х | Х | | Х | Х | Х | | Х | Х | Х | Х | | |
| Select Rentals at Sunserra in Crescent Bar 23572 Sunserra Loop N.W. #3 Quincy 98848 | (509) 787-1304 selectrentals.com info@selectrentals.com | VR 110 | 500 400 | |) | (| х | Х | Х | Х | Х | | Х | Х | | | Х | Х | Х | Х | | |
| BEVERLY | | | - 00 | ęs × | | | , | | | | | \% | | | Prin | | | | | 20 | | |
| RV PARKS & CAMPGRO c-cabin cg-campgrounds vr-vacation rental s-seas | UNDS | Lodgina | Rafesi Ga | od laurch | Hokups | Stations | eller Pets h | Mater Water | lien Pollth | oud's Cabinic | ottage Ref | Pare | Arthring Agardi | Pichic P | Clonb des | rent Control | Post Re | Fish Ba | Playdr | und Grocer | Store Toilet | \aundr |
| Sand Hollow Campground 11094 State Hwy 243 Beverly 99321 | (509) 754-5085 grantpud.org/visit-us | CG | | | | | Х | Х | | | | | Х | Х | | Х | | | | | Х | |
| MATTAWA RV PARKS & CAMPGROU C-CABIN CG-CAMPGROUNDS VR-VACATION RENTAL S-SEASC | JNDS | Lodding | Kafei. 6 Me beng | es Peak Peak Peak Peak Peak Peak Peak Peak | . Hode up's | Station! Show | ener Petsh | lowed Nater | New Pullity | oudf | ottage Ref | Pane PoolSi | Teat of | Pictic P | digan b | Leger valid | inding Real Re | rital Fish Ba | Playdic | no? Grocer | Giore Toilet | laundt |
| Desert Aire Golf Course & RV Park 504 Clubhouse Way S.W. Desert Aire 99349 | (509) 932-4439 daoa.org | C 10 | 33 25 | х | | Х | Х | | Х | | | Х | Х | Х | Х | | | | X | Х | Х | |
| Jackson Creek Fish Camp 30998 SR 243 Mattawa, WA 99349 | (509) 754-5085 grantpud.org/visit-us | CG 10 | | | | | х | Х | | | | | Х | Х | | Х | | | | | X | |
| Priest Rapids Recreation Area Campground 302 Desert Aire Dr. S.W. Desert Aire, WA 99349 | (509) 754-5085 grantpud.org/visit-us | CG 14 | | (| | | х | Х | | | | | Х | X | | Х | | | | | Х | |
| DESERT AIRE | | | . 30 | ÷ \ | | | | | | | | | | | | | | ,s | | | | |
| ACCOMMODATIONS M-MOTEL H-HOTEL B-BED & | BREAKFAST | Loddina | Rate: Peak | off Pearl | ing Rome | duantilou Free | Healtasi Heeli | ifi Microt | ave frides Vitcher | ette Units Swinni | 134° B | ach a Swittle | relevision | or Kid tie | nditt Petrie | ndly Spanne | ssale set | center Smoke | Hee ADA HI | endth Free Pr | Room | ervice Jaundr |
| Desert Aire Motel 103 Thunderbird Way N Desert Aire 99349 | (509) 932-4300 | M 24 | 99 | | | | х | Х | Х | | | | X | Х | | | | Х | Х | Х | | |
| DESERT AIRE | | | ශ් | , jo | | | á | | | | | **; | | | Pili | | 6 | | | 8 | | |
| RV PARKS & CAMPGROU C-CABIN CG-CAMPGROUNDS VR-VACATION RENTAL S-SEAS | UNDS | Lodding | Rafei. 6 | oat lainch | Hook-up's | Stations | ewe. Pete h | noned Nater | lien Pullith | oud's Cabinic | ottade Ref | Sale | West O | Pichic P | Clonb B | eservation (S | Roat Re | Fish Br | Playdr | Grocer, | Store Toilet | \aundr |
| Desert Aire Golf RV Park 504 Clubhouse Way S.W. Desert Aire 99349 | (509) 932-4839 | RV 17 | | (X | х | Х | х | Х | X | | | X | | X | | | | | Х | Х | X | |




18. HISTORICAL MARKER - "CALLING THE HEALING WATERS" MONUMENT

Be sure to walk down to the lake and "feel" the water. You will learn why it's called Soap Lake.

19. LAKE LENORE CAVES

There are seven caves accessible by the maintained trail. The area abounds with other caves that are not on the established trail. These caves were formed during the Montana floods 12,000 years ago when the area was inundated with rushing water from the glacial Lake Missoula as ice damming the lake melted. The caves are thought to have been used by the Sinkiuse (sing-keeooz) Indians for habitat and storage. The Lake Lenore fish hatchery is across the road. Lake Lenore is home to the Lahontan Trout, a rare (not native) to the area trout, and offers great fly fishing during the early spring season. Rest rooms are across the highway at the fish hatchery.



TAKING A MUD HEALING TREATMENT AT SOAP LAKE

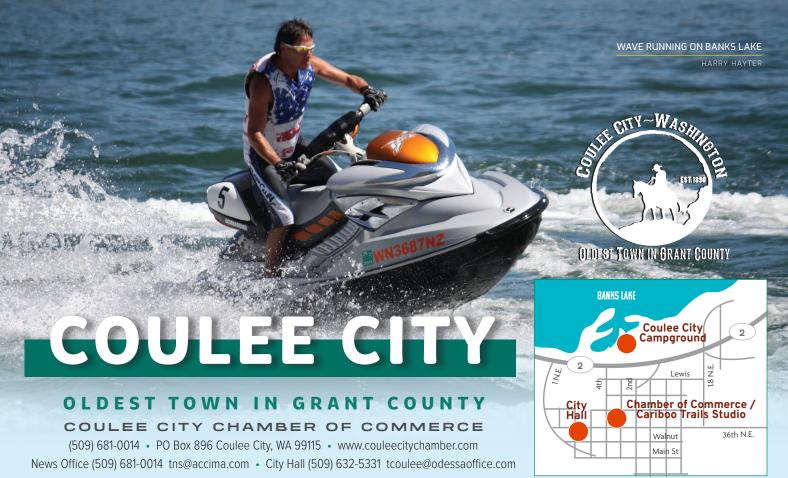
HARRY HAYTER



| SOAP LAKE ACCOMMODATIONS M-MOTEL H-HOTEL B-BED 8 | & BREAKFAST | Lodoji | O We P | nits See Ad | or Page or Page | Restaut | antilound Free Br | e Eddast Free Mil | ri Nicrov | izwelfridde Kitchen | ette Urits Swiftmir | o Rool | ach a Smith | (elevisis | in Kidhiet | ethe | Spalmas | sage ser | ices Center Snoke: | ice NDA-Hie | the by | king Room | service Laundry |
|---|--|---------|-----------|----------------|--------------------|---------|----------------------|-------------------------|--------------|------------------------|------------------------|--------|-------------|-----------|---------------|------|---------|----------|--------------------------|----------------|--------|-----------|--------------------|
| Masters Inn 404 4th Ave. N.E. Soap Lake 98851 | (509) 246-1831 mastersinnsoaplake.com | M 17 | 139 63 | | | | Х | Х | Х | х | | Х | | Х | Х | Х | | | Х | Х | Х | | |
| Soap Lake Natural Spa and Resort 236 Main Ave. E. | (509) 246-0462 soaplakeresort.com | M 45 | 395 35 | | х | | | Х | Х | х | | Х | | Х | х | Х | х | | | Х | х | | |

| SOAP LAKE | | | C. | oaces ; | <i>*</i> | | | į. | | | | J | NS | | 4 | Pijj | | 6 | | | _S Q | | |
|---|---|--------------------------------|-----------|-------------|-------------|-------------|--------------------------|----------------|-------------|-------------|-----------------|------------------------|-------------|-------------|-------------|-------------------|----------------------|-------------|---------------|-------------|----------------|----------------|----------------|
| RV PARKS & CAMPGRO C-CABIN CG-CAMPGROUNDS VR-VACATION RENTAL S-SEA: | UNDS T-TEEPEES SONAL | ^{log} gi _l | Aller Pe | 80 at lai | rdi Hook | Dump Sta | ition/Selvers Showers | , Pets Alla | wed view | Pull-thro | udh Cabin Co | tage Ren Leel Propi | PoolSing | Teal-roll | nd Availati | iliel Group Pr | zserválio Tentica | Boat Re | had fish Ball | Playdig | and Grocery | tore Toilet | \ ² |
| Smokiam RV Resort 22818 Hwy 17 N. Soap Lake 98851 | (509) 246-0413 smokiamrvresort.com | CG 87 C 2 T 10 | 279 44 | x x x | x x x | x x x | x x x | x x x | x x x | x x x | х | x x x | x x x | x x x | x x x | x x x | x x x | x x x | | x x x | x x x | x x x |) |
| Smokiam Campground 515 Daisy St. N. Soap Lake 98851 | (509) 246-1211 soaplakewa.gov/smokiam-camp- ground-kampers-korner | RV 27 CG 15 | | | X | X X | X X | x x | X X | Х | | | X | X X | X X | | х | | | x x | | X | |
| Soap Lake RV Park 340 W. Main St. Soap Lake 98851 | (509) 246-0111 | C 13 | 40 | | х | | | Х | Х | | | | | | Х | | | | | | | | |





Coulee City lies within the bed of the great Grand Coulee nestled amongst canyons, lakes and rolling fields of grain. This all-American community was platted and dedicated in the spring of 1890 and is the oldest town in Grant County. It stands on what is known since 1858 as the middle pass across the canyon or years later called McEntee's Crossing of the Grand Coulee. A time when this area was uninhabited wilderness McEntee would drive cattle over the middle pass and hundreds of miles north to British Columbia where he would sell them, along with

his pack horses, to miners and return by foot.

Sitting on the south end of Banks Lake, this rural community is rooted amongst some of the best fishing and hunting areas this country has to offer. Grand Coulee Dam and the Laser Light Show are just shy of 30 miles north of Coulee City. Dry Falls, part of the Ice Age Floods is a few miles south of Coulee City, just one of the scenic wonders that surrounds the area. Many recreational lakes, campgrounds and parks dominate the area. Other highlights include Summer Falls, the Lenore Caves, and Steamboat Rock. for event updates and additions. For event updates and additions visit www.couleecitychamber.com

LAST STAND RODEO

www.laststandrodeo.com Facebook "Coulee City Last Stand Rodeo"

One the oldest small rodeo of the PRCA (Professional Rodeo Cowboy Association), the Coulee City Last Stand Rodeo is held each year over Memorial Day Weekend in May. This little rodeo attracts many of the top cowboys in the PRCA and is essentially the season kickoff rodeo in the Columbia River Circuit.

The rodeo is held at the historic Ted Rice Rodeo Arena, which affords spectators the chance to be up close and personal with the cowboys and the rough stock, including the bulls. Each year more and more events are added at the arena from Junior and High School Rodeos, Barrel Racing Events and the Rascal Rodeo. With the rodeo, great weather, spectacular scenery and exciting atmosphere, the Coulee City Last Stand Rodeo promises to provide a great weekend of action packed entertainment for the whole family. So whether you're looking for a place to get away from the hustle and bustle of the city or just feel the call to "get back to nature" while hanging your hat by the campfire; the Coulee City area is where you'll want to be. A perfect place to visit - not to mention a great place to live!

ANNUAL EVENTS

Kids Easter Egg Hunt April 8
FREE Kids Fishing Derby April 15
Open Fishing Season April 22
Last Stand PRCA Rodeo & Celebration May 26-28
Coulee City Junior Rodeo TBD
Cool Cars at Coulee City Car Show June 24

Please confirm our events with the Chamber website

WWW.COULEECITYCHAMBER.COM

Dec. 3

Christmas Tree Lighting & Santa's Visit



20. LENORE / ALKALI LAKES WILDLIFE VIEWING

Halfway between the highway and Lake Lenore Caves is an ADA accessible crushed gravel trail to the north. Hike for 1/3 mile to an overlook that is an excellent spot for observing waterfowl and shorebirds.

21. HISTORICAL MARKER "THE CARIBOO CATTLE TRAIL"

22. BLUE LAKE RESTROOMS & PICNIC AREA

23. SUN LAKES STATE PARK & RESORT

The Vic Meyers Classic Sun Lakes Golf Course is on your left and a commercial RV/Camping area on your right as you travel down the hill to the park. This 3,710-acre park has a tree-shaded picnic area, swimming, boat and paddle boat rentals, cabins, mini-golf, 9-hole golf course, restrooms, store and restaurant.

24. DRY FALLS VISITOR INTERPRETIVE CENTER

(509) 632-5214 Dry.Falls@parks.wa.gov

Dry Falls was created when glacial Lake Missoula, which covered much of the area now known as Western Montana, overflowed its ice dam. Evidence indicates glaciers advanced and blocked the Clark Fork River as many as









- 55 sites with full-hookup facilities with 19 pull-thru sites
- Many tent sites
- Facilities include dump station
- Most sites shaded great setting for families
- Public launching & docks
- Deep water boat basin & breakwater

- Swimming area
- · Large playground
- Clean restrooms & hot showers, including handicap accessible stall & shower (April - Oct)

PAYSTATION KIOSK ~ ACCEPTS CASH, CREDIT & DEBIT CARDS! WE ARE UNDER CONSTRUCTION ~ WATCH FOR IMPROVEMENTS

WWW.COULEECITYWA.ORG

Located on the south end of Banks Lake - 3 blocks from downtown. Reasonable Rates.

NO RESERVATIONS

1st Come - 1st Served - Always!

COLIL FE CITY

| COOLEE CITY | | Jodgiol Die Frank Deep Books Broke filodie Hill of the Hill of the Hill of the Hill of the Shift of the Shift of the Hill of the Shift | | | | | | | | | | | | | | | | | | | | |
|--|--|---|------------|--------------|---------|---------|--------------------|--------|------------------------|-----------------------|---------|----------------|----------|----------------|-------------------|----------------|-----------|-----------------|--------------|---------|------|--------------------|
| ACCOMMODATIONS M-MOTEL H-HOTEL B-BED 8 | BREAKFAST | Lodgino | We knig | off Per Regi | e Rooms | tree Br | eaklast Free Wi | Nicron | avel Fridge Witcher | Ette Units Switten | lake Be | each a Swittle | Televisi | or Kid-file | ndhy Pet-frief | ndhy Spalm? | ssage set | Center Smoke | ree ADA.Hill | thee by | Room | service Laundry |
| Ala Cozy Motel 9988 Hwy. 2 E. Coulee City 99115 | (509) 632-5703 (877) 678-2918 alacozymotel.com | M 10 | 88 75 | | | | Х | Х | Х | | | | Х | Х | Х | | | Х | | Х | | |
| Banks Lake Lodge 109 N. 6th St. Coulee City 99115 | (509) 632-5596 bankslakelodge.com | M 13 | 135 84 | | | | Х | Х | Х | | | | Х | Х | Х | | | Х | | х | | |
| Blue Lake Resort 31199 Hwy. 17 N. Coulee City 99115 | (509) 770-2267 bluelakeresortwashington.com | M 10 S | 95 60 | | | | Х | Х | Х | | Х | Х | | Х | Х | | | Х | Х | х | | |
| Coulee Lodge Resort 33017 Park Lake Rd. N.E. Coulee City 99115 | (509) 632-5565 couleelodgeresort.com | M 14 | 150 90 | | | | Х | Х | Х | | Х | | | Х | Х | | | Х | | х | | |
| Sun Lakes Park Resort 34228 Park Lake Rd. N.E. Coulee City 99115 | (509) 632-5291 sunlakesparkresort.com | RV 144 C 71 | 308 135 | | X | | | Х | Х | Х | | | | X | Х | | | Х | Х | Х | | |

85 times in the last 16,000 years creating the large lake. The largest lake was formed 12,000-17,000 years ago, and its sudden draining produced the last and greatest flood. Scientists estimate the flood waters were once 300 feet above one's head. The eroded canyon is 3.5 miles wide and the small lakes are 400 feet below the rim. In comparison, Niagara Falls is one mile wide with a 165-foot drop. The interpretive center, along with an artist's conception of how the area looked when the Columbia River flowed over the Coulee area, offers an excellent video presentation on the geologic history of the area. This site is managed and maintained by the WA State Parks Service.

25. COULEE CITY CHAMBER OF COMMERCE

(509) 681-2018 PO Box 896 Coulee City, WA 99115 www.couleecitychamber.com

The oldest town in Grant County is a regular stop on the Caribou Trail. The city park has campgrounds, day use area, swimming beach, a boat launch, and mooring docks inside a man made jetty.

26. HARTLINE

Walk up Willard Street (Main Street) and visualize saloons,

mercantile, hotels, stables and blacksmiths. Before modern vehicles transported families to large towns for shopping, this community was a hub of activity for many miles around.

27. BANKS LAKE

Banks Lake is a 28-mile long reservoir, which was filled in the 1950s to provide irrigation water to the Columbia Basin. Created by the U.S. Bureau of Reclamation to store water for irrigation of the Columbia Basin, the reservoir starts just east of the city of Grand Coulee and extends to Coulee City. The reservoir is filled with water that is pumped up 280 feet from Lake Roosevelt through giant tubes. Banks Lake Is renowned for its great fishing, boating, swimming, and wildlife viewing. The marina offers great walleye fishing and annual bass tournaments.

28. THE GRAND COULEE

Enjoy this geologic marvel along Hwy 155. The upper Grand Coulee, 28 miles long, 1 to 5 miles wide, is an 800 feet deep canyon carved by the Ice Age Floods 15,000 years ago. There are scenic vistas, waterfalls in the early spring and the changing colors of the Coulee walls at different times of the day and in the different seasons. Banks Lake now fills the bottom of the Grand Coulee.

29. MILLION DOLLAR MILE

On Hwy 155, Mile Post 7, approximately 9 miles north of Coulee City, huge cuts in the basalt walls of the Coulee allow Hwy 155 to raise from the floor of the Grand Coulee to the top of the Coulee's wall and then descend back to the floor. To accommodate the formation of Banks Lake, the one-mile stretch of road cost approximately one million dollars, a huge cost in 1948. The view from the road is one of defining scenes of the Coulee Corridor.

30. STEAMBOAT ROCK STATE PARK

Phone (509) 633-1304 Toll-free (888) 226-7688 www.parks.wa.gov


This 3200-acre park has swimming, hiking and boating. There is a sandy beach and sheltered swim area (no lifeguards), bathhouse, concession stand, grassy picnic area with playground equipment, and a wonderful view of Banks Lake and Steamboat Rock. The two-mile trail that leads to the summit of Steamboat Rock is right across the road from the parking area. This is rattlesnake country, so be on the lookout at all times. Year-round reservations for individual campsites are available (park fees).



| RV PARKS & CAMPGRO C-CABIN CG-CAMPGROUNDS VR-VACATION RENTAL S-SEA | DUNDS | loding | Ne kates. Sa | es Off Peol | t full Hoc | Ditub. | Stations | net Pets A | oned Water | e ^M | oudh (abin) | ottade Ref | Page | Arthing Year, o | and Available Pichic P | Group Jes P | keservation Tentica | hod Re | intal Ba | of bayon | nog Jund Groceri | store Toilet | Laundry |
|--|--|-------------------------------|-----------------------|-------------|------------|-------------|-------------|---------------|-------------|----------------|-------------|-------------|-------------|-----------------|------------------------|----------------|------------------------|-------------|-------------|-------------|------------------------|-----------------|-------------|
| Banks Lake Lodge 109 N. 6th St. Coulee City 99115 | (509) 632-5596 bankslakelodge.com | C 6 | 135 84 | | Х | Х | | Х | | Х | Х | | | | Х | Х | | | | Х | | | |
| Blue Lake Resort 31199 State Hwy 17 N Coulee City 99115 | (509) 770-2267 bluelakesresortwashington.com | RV 36 CG 19 C | | x x x | Х | x x x | x x x | x x x | x x x | Х | | x x x | x x x | | | x x x | x x | x x x | x x x | x x x | x x x | x x x | x x x |
| Coulee City Community Campground South end of Banks Lake Coulee City 99115 | (509) 632-5331 couleecity.com | C 125 | 35 25 | Х | Х | Х | Х | Х | X | X | | | Х | X | X | X | X | | | Х | | X | |
| Coulee Lodge Resort 33017 Park Lake Rd. N.E. Coulee City 99115 | (509) 632-5565 couleelodgeresort.com | CG 22 C 6 VR 8 | | x x x | Х | x x x | x x x | x x x | x x x | | Х | x x x | x x x | | | x x x | х | x x x | Х | | x x x | x x x | x x x |
| Sun Village Resort 33575 Park Lake Rd. N.E. Coulee City 99115 | (509) 632-5664 sunvillageresort.com | RV 90+ C 19 S | 135 60 28 28 | x x | х | | | x x | x x | Х | x x | x x | x x | | x x | x x | Х | x x | | x x | x x | x x | X X |
| Sun Lakes Park Resort 34228 Park Lake Rd. N.E. Coulee City 99115 | (509) 632-5291 sunlakesparkresort.com | RV 308 C 135 | | x x | Х | x x | X X | x x | | Х | | X X | x x | | | | Х | X X | X X | | X X | X X | x x |
| Sun Lakes-Dry Falls State Park 34875 Park Lake Rd. N.E. Coulee City 99115 | (509) 632-5583 parks.wa.gov/298/Sun-Lakes- Dry-Falls | RV 40 CG 96 | 50 35 | x x | | x x | X X | X X | X X | Х | | | x x | X X | X X | Х | x x | | | x x | | X X | |



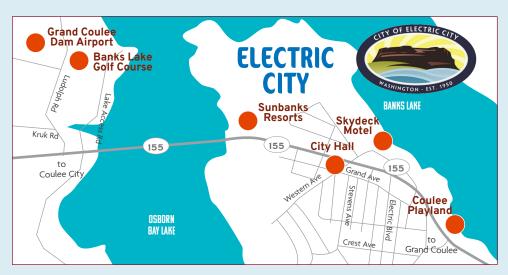




A BEAUTIFUL PLACE WITH BEAUTIFUL PEOPLE

CITY OF ELECTRIC CITY

Phone (509) 633-1510 • Fax (509) 633-1401 • PO Box 130 Electric City, WA 99123 • electriccity.us





Incorporated in 1950, Electric City offers outstanding recreational activities like fishing, boating, climbing, camping and generally enjoying the wonderful eastern Washington climate. Located just a few miles from the Grand Coulee Dam and Lake Roosevelt, numerous opportunities exist to enjoy yourself. Electric City is a beautiful place with beautiful people.

Electric City offers year round fishing, an 18-hole golf course, access to miles of lakes for water sports, and a wide variety of camping, lodging and RV facilities like Steamboat Rock State Park, Sunbanks Resort, Coulee Playland, and the lake front SkyDeck Motel.

Come and tour the historic Grand Coulee Dam, "the largest concrete structure in the United States". Enjoy the warm summer weather, attend local festivals, rodeos and music events. Go on a hiking adventure at Northrup Canyon, view the unique Ice Age Flood geology, or just relax and get away from the big city for a while.

Are you the outdoorsman who likes to hunt? From September through March the Electric City area offers unparalleled hunting opportunities encompassing many acres of state and federal land that offers free hunting. No matter if you're in pursuit of fur, feathers, horns or scales, the area has much to offer a dedicated sportsman. Whether it's fun and recreation, or rest and relaxation, Electric City is waiting just a few hours away from anywhere in Washington. Electric City is accessible by air or small aircraft.

Annual events often include fishing tournaments, music festivals, rodeos, Colorama Festival, Kids Festival, Fourth of July Festival and Run the Dam Festival. Check out Electric City's website at www.electriccity.us for 2023 news and event dates.

ANNUAL EVENTS

| April 14-16 |
|-------------|
| May 18-21 |
| June 1-4 |
| Sept.7-10 |
| September |
| Sept. 15-16 |
| |

| ELECTRIC CITY ACCOMMODATIONS M-MOTEL H-HOTEL B-BED 8 | & BREAKFAST | Lodejin | Alpe HU | see Ado | n Page | Restaura | Free Bre | Akast Free Wift | Micromay | elfridge Kitchené | te Units Switting | Sool Sool | ach & Swift Shuttle | Televisio | r Kid-filer | ally petrier | dhy Spannae | Sage Servi | leter Snoker | iee North | tice Pa | Room . | service Laundri |
|--|--|--------------------------------|---------------|----------------------|--------------|-------------|--------------|--------------------|-------------|----------------------|----------------------|-------------|------------------------|------------------|----------------|--------------|-------------------------|---------------|-----------------|--------------|-----------------|-----------------|--------------------|
| Sky Deck Motel 118 Miller Ave. N.E. Electric City 99123 | (509) 633-0290 skydeck@skydeckmotel.com | M 21 | 200 80 | | | | | Х | | Х | Х | Х | | Х | Х | | | | | Х | Х | | |
| ELECTRIC CITY RV PARKS & CAMPGRO C-CABIN CG-CAMPGROUNDS VR-VACATION RENTAL S-SEA: | | Lodgin | Type Aster Pe | paces all off Per | at Full Hook | Only St. | ation/sewers | , Pets Allici | med Vei | on Palliture | oudi catinicat | icel Profi | are PoolSwit | nning Year ou | nd Availabi | Group Pr | zservations Tent Car | s John Red | ital Ball | , Tadde S | no ^R | Store Toilet | Laundry |
| Coulee Playland Resort 401 Coulee Blvd. E. Electric City 99123 | (509) 633-2671 couleeplayland.com | RV 58 CG 6 VR 1 | 49 40 | x x x | Х | x x x | x x x | x x | x x x | х | | x x x | x x x | x x x | x x x | | x x | x x x | x x x | | x x x | x x x | x x x |
| Jones Bay Campground Jones Bay Road off State Hwy 155 N. Electric City 99123 | (509) 633-1304 | CG 44 | | | | | | х | Х | | | | х | Х | | | Х | | | | | Х | |
| Osborne Bay Campground Off State Hwy 155 Electric City 99123 | (509) 633-1304 | CG 26 | | Х | | | | Х | Х | | | | Х | Х | | | Х | | | | | Х | |
| Steamboat Rock State Park 51052 Hwy 155 N. Electric City 99123 | (888) CAM-POUT (226-7688) parks.wa.gov | RV 188 CG 26 C | 50 25 | x x | x x | x x | x x x | x x | x x | x x | | x x x | | X X | x x | | х | | | x x | | x x x | |


75 55

(509) 633-3786

sunbanksresort.com

SunBanks Lake Resort

57662 Hwy 155 N. Electric City 99123



Х



31. NORTHRUP CANYON EAGLE VIEW SITE

Phone (509) 633-1304 Toll-free (888) 226-7688 Eagle Viewing: December - March

Located east off of SR 155 at mile marker 19, directly across from Steamboat Rock State Park rest area. The site has parking, restrooms, interpretive signage and trails. To reach the Eagle Viewing Area, take the one mile

gravel road to the parking lot. Walk past the gate about 100 yards and find a gravel trail on the left that ascends the small hill to the Eagle View site. Look east across the canyon towards the rim and you may see bald eagles roosting in the pines and fir trees December through March. The best viewing time is 2pm until dusk as the Eagles return each afternoon to roost for the night (Use

proper birding ethics, do not disturb these birds). Northrup Canyon is also an exciting place for day hikes in the spring, summer and fall. Northrup Point watercraft access is available 24 hours a day. Northrup Canyon has five campsites for equestrian campers. These sites require a reservation (park fees).

32. HISTORICAL MARKER - "STEAMBOAT ROCK"

BANKS LAKE GOLF COURSE

(509) 633-1400 19849 Ludolph Rd. Electric City, WA 99123 bankslakegolfcourse.webs.com

Banks Lake Golf Course is a public 18-hole course with great fairways on scenic Banks Lake in Electric City featuring golf club and cart rentals, bar and banquet room, outside deck area, putting green, driving range, membership packages and nearby accommodations.

33. ELECTRIC CITY

Electric City is situated on beautiful Banks Lake and offers spring and summer bass tournaments and blues festivals.

34. NORTH DAM PARK

Located between the towns of Electric City and Grand Coulee; enjoy a walk across North Dam on the paved roadway (ADA accessible). Look to the left of the road and you will see the canal that is used to fill Banks Lake. Enjoy a picnic (ADA accessible tables) and view the Gehrke Windmills. ADA accessible restrooms are available to use.



| ACCOMMODATIONS M-MOTEL H-HOTEL B-BED & | | Lodging | He ky | See Ad | We find b | koons Restaura | Free Bre | s cakast wift | Micronal | elfidge Kitchene | Swithing | Soo _l | Shiftle Shift | , relevision | Kid-frien | JH Pethier | Spalmae | Sage Servi | ces enter snoke tr | ee NDA.fried | tiee Pai | ROOM SE | Laundry |
|---|--|---------|-----------|--------|-----------|-------------------|----------|---------------|----------|---------------------|----------|------------------|---------------|--------------|-----------|------------|---------|------------|--------------------------|-----------------|----------|---------|---------|
| Columbia River Inn 10 Lincoln Ave. Coulee Dam 99116 | (509) 633-2100 (800) 633-6421 columbiariverinn.com | M 36 | | | Х | | | Х | х | х | Х | | | Х | Х | х | | Х | Х | Х | Х | | Х |
| Grand Coulee Center Lodge 404 Spokane Way Grand Coulee 99133 | (509) 633-2860 (866) 633-2860 grandcouleecenterlodge.com | M 32 | 208 80 | 61 | | | Х | х | X | X | | | | X | X | X | | | х | X | X | | |
| Trail West Motel 108 Spokane Way Grand Coulee 99133 | (509) 633-3155 trailwestmotelgrandcoulee.com | M 26 | 132 70 | | | | | Х | х | Х | Х | | | Х | Х | Х | | | х | х | Х | | |

| GRAND COULEE RV PARKS & CAMPGRO C-CABIN CG-CAMPGROUNDS VR-VACATION RENTAL S-SEAS | UNDS GONAL | \oddiff | o The the Rates. | Spaces Spaces Roal | ed and ho | Onub o | Station Services | ger S Pets M | oned Vi | Pull th | oudh (sain) | attage Rei | pare Podlski | Teat.ro | Jund Avail | goilles Ries Group | keservalio Tento | noing Boat Pe | ental Çish Bai | all added | nor Grocery | tole to the | Laundry |
|---|---|----------------------|------------------|--------------------------|-----------|--------|------------------|-----------------|---------|---------|-------------|------------|--------------|---------|------------|--------------------------|---------------------|---------------|-------------------|-----------|----------------|-------------|---------|
| Grand Coulee RV Park Hwy. 174 Grand Coulee 99133 | (509) 633-0750 grandcouleedam.com/gcrv | RV 36 CG 10 | | | х | | x x | Х | Х | X X | | | | X X | X X | X X | Х | | | | | X X | x x |
| Kings Court RV Park 212 E. Grand Coulee Ave. Grand Coulee 99133 | (509) 633-3655 kingscourtrvpark.com | RV 24 | 40 30 | | Х | | x x | x x | | Х | | x x | | x x | | | Х | | | | | X X | Х |
| Spring Canyon Campground 1008 Crest Dr. Coulee Dam 99116 | (877) 444-6777 recreation.gov | C 87 | 55 9 | | | X | | X | Х | X | | | | | Х | Х | Х | | | Х | | Х | x x |







35. GRAND COULEE / GRAND COULEE DAM

Grand Coulee Dam Area Chamber of Commerce Phone (509) 633-3074 17 Midway Ave. Grand Coulee, WA 99133 www.qrandcouleedam.org

Grand Coulee Dam and Visitor Center (on SR 155). View the dam at various view points, then pull into the Visitor Center (lots of parking, including RVs) to learn about this National Historic Treasure. View displays and watch movies about Grand Coulee Dam or take a guided tour (open year round). From Memorial Day weekend through September nightly, watch the world's largest laser light show on the face of Grand Coulee Dam as water cascades down the face of the Dam, the laser show tells the



story of the Columbia River, Grand Coulee Dam and the Columbia Basin Irrigation Project. Contact (509) 633-9265 for more information about the project.

COULEE DAM HISTORIC WALKING TOUR

(509) 633-3074 chamber@grandcouleedam.org www.grandcouleedam.org

Sneak a peek of the mid 1930s government camp on this walking tour of historic Coulee Dam. Walk across the Coulee Dam bridge and read about the construction of Grand Coulee Dam, then walk the north side of the Bridge and learn about the geology of the Grand Coulee Dam Area, and the Ice Age Floods that carved the topography of the inland northwest. See the machinery used to construct the Dam. Enjoy three city parks, with playground equipment, picnic areas and restrooms.

DOWNRIVER TRAIL

Need to get the "driving kinks" worked out? Take an enjoyable walk or bike ride along the 6.5-mile Down River trail (packed gravel surface). The trail follows the east bank of the Columbia River/Lake Rufus Woods below Grand Coulee Dam with scenic views and wildlife observation. Vault toilets strategically located along the trail. Maps can be secured at the visitor center.

36. LAKE ROOSEVELT NATIONAL RECREATIONAL AREA

Rent a houseboat or visit one of the 28 NPS campgrounds located along the 660 miles of shoreline around Lake Roosevelt. The sites vary from fee campgrounds with major facilities, picnic areas, swim beaches, and interpretive programs to primitive boat in campgrounds. The Colville Confederated Tribes and the Spokane Tribe also have campgrounds and visitor facilities. Visit the National Park Service website at www.nps.gov/laro or



call (509) 633-9441. If you are visiting the area, drop by the NPS bookstore at 1008 Crest Drive.

37. COULEE DAM

The town of Coulee Dam boasts a history rich in stories building of the mighty Grand Coulee Dam. From the well-planned engineer's town, to moving an entire section of Mason City to make way for the construction of the third powerhouse, Coulee Dam holds a vast treasure of information just waiting to be explored. Start at the Dam's Visitor Arrival Center and follow the pictorial signs on the bridge and walking museum.

COULEE DAM CASINO

Phone (509) 633-0766 Toll-free (800) 556-7492 515 Birch St. Coulee Dam, WA 99116 www.colvillecasinos.com/coulee-dam-casino

Coulee Dam Casino is located right below the spillway of the Grand Coulee Dam in Coulee Dam, Washington. Enjoy live entertainment on the weekends, see the laser light show on the one-mile wide dam in the summer months, have a bite to eat in the deli, or enjoy drinks in the spillway lounge.

THIS COMPLETES THE COULEE CORRIDOR NATIONAL SCENIC BYWAY DRIVE.





GRAND COULEE

GRAND JEWEL OF THE COULEE CORRIDOR

GRAND COULEE DAM AREA CHAMBER OF COMMERCE

(509) 633-3074 • 17 Midway Ave. Grand Coulee, WA 99133 • grandcouleedam.org

The Grand Coulee Dam community offers the largest and most popular tourist attraction in Eastern Washington. The massive Grand Coulee Dam forms the backbone of the economy and the beauty for the Coulee Corridor. The dam diverts water from the Columbia River that forms many of the area's lakes, provides the irrigation source for crops, and furnishes a large portion of the electric power for the Pacific Northwest. It's also a great place to visit and beautiful to see.

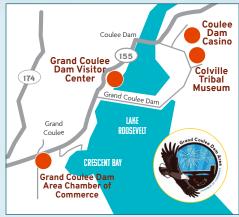
One of the most astounding and beautiful drives in the state takes you along the Grand Coulee – the huge canyon cut from solid rock by Ice Age Floods. The Upper and Lower Grand Coulees hold a string of jeweled lakes that glow in the summer sun, with beaches and fishing and wildlife offered to all. Steamboat Rock State Park, one of the most popular parks in the state, is nestled between the glassy waters of Banks Lake and mammoth Steamboat Rock, rising 800 feet above the lake.

At the north end of Banks Lake in the Upper Grand

Coulee lies the Grand Coulee Dam community, with recreational opportunities, motels, campgrounds and restaurants. The Visitor Center at the Grand Coulee Dam offers modern, interactive, fun and educational exhibits. And the dam itself is so large you'll feel deceived when you realize it.

All this sits at the center of three huge lakes: Banks Lake, Lake Roosevelt, and Rufus Woods Lake. Lake Roosevelt stretches 150 miles north to Canada and offers the National Park Service's Lake Roosevelt National Recreation Area, with parks, camping, fishing and boating opportunities unmatched in the Northwest.

Rufus Woods Lake, below the dam and above Chief Joseph Dam, offers undeveloped beauty to boaters and fishing that draws anglers from hundreds of miles. While enjoying the beauty of the Coulee Walls, check out the dining, accommodations, shopping, hiking and the friendliness of our area. In all, the area offers more than 600 miles of undeveloped shoreline that provides both a stunning visual panorama for



the casual visitor and unparalleled boating experiences. Come to the Coulee, the gem of the corridor and a truly amazing place.

ANNUAL EVENTS

Triple Fish Challenge April 14-15
Colorama May 12-14
Koulee Kids Fest June 17
First Friday Night Market June-October
Festival of America July 3-4
Run the Dam Festival September 15-16
Vintners & Brewers Auction December 2

Please visit our website for upcoming events grandcouleedam.org

A house becomes a home when the ones you love move in



COLDWELL
BANKER
TOMLINSON
RANCH & HOME

Coldwell Banker Tomlinson Ranch & Home

Helping loved ones move into the community for over 80 years.

1000 Pioneer Way, Moses Lake • 509-766-0300 • www.cbmoseslake.com







509.633.3155 trailwestmotelgrandcoulee.com 108 Spokane Way, Grand Coulee





PLACE YOUR BET







12 TRIBES LAKE CHELAN CASINO

455 WAPATO LAKE ROAD I MANSON. WA 98831 509.687.6911

12 TRIBES OMAK CASINO HOTEL

28968 HIGHWAY 97 I OMAK, WA 98841 509.422.4646

12 TRIBES COULEE DAM CASINO

515 BIRCH STREET | COULEE DAM, WA 99116 509.633.0766





